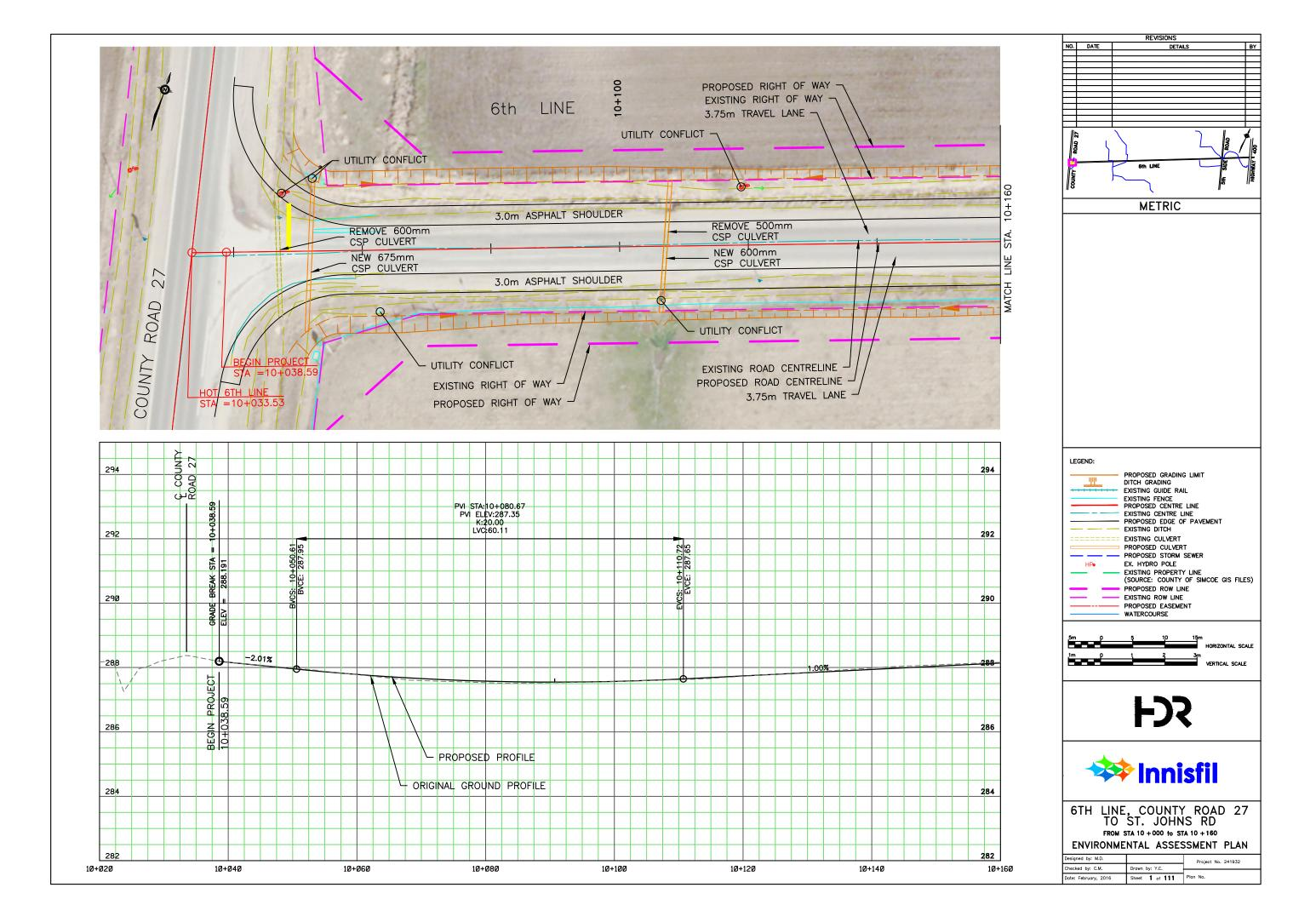
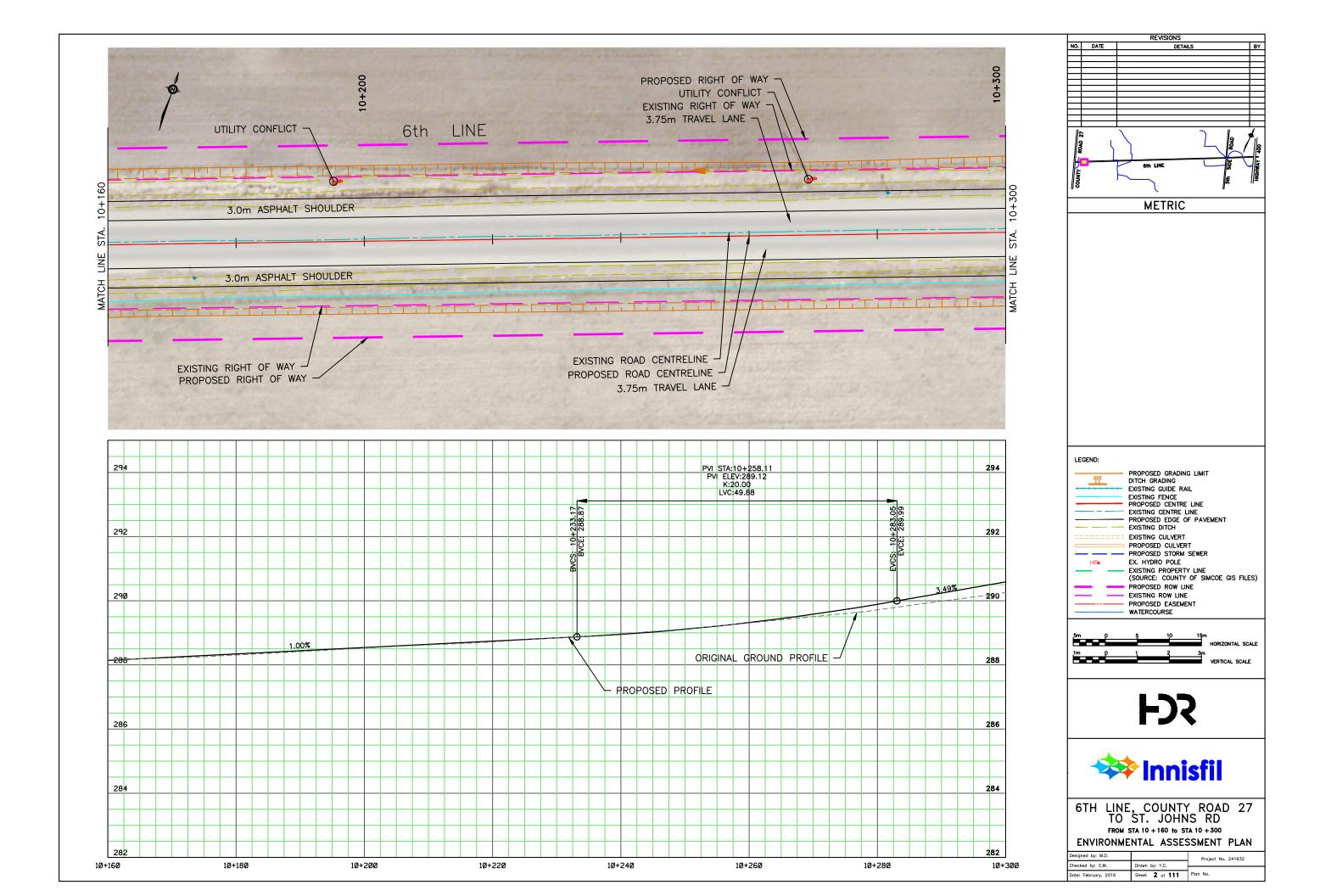
## 6<sup>th</sup> Line Municipal Class Environmental Assessment

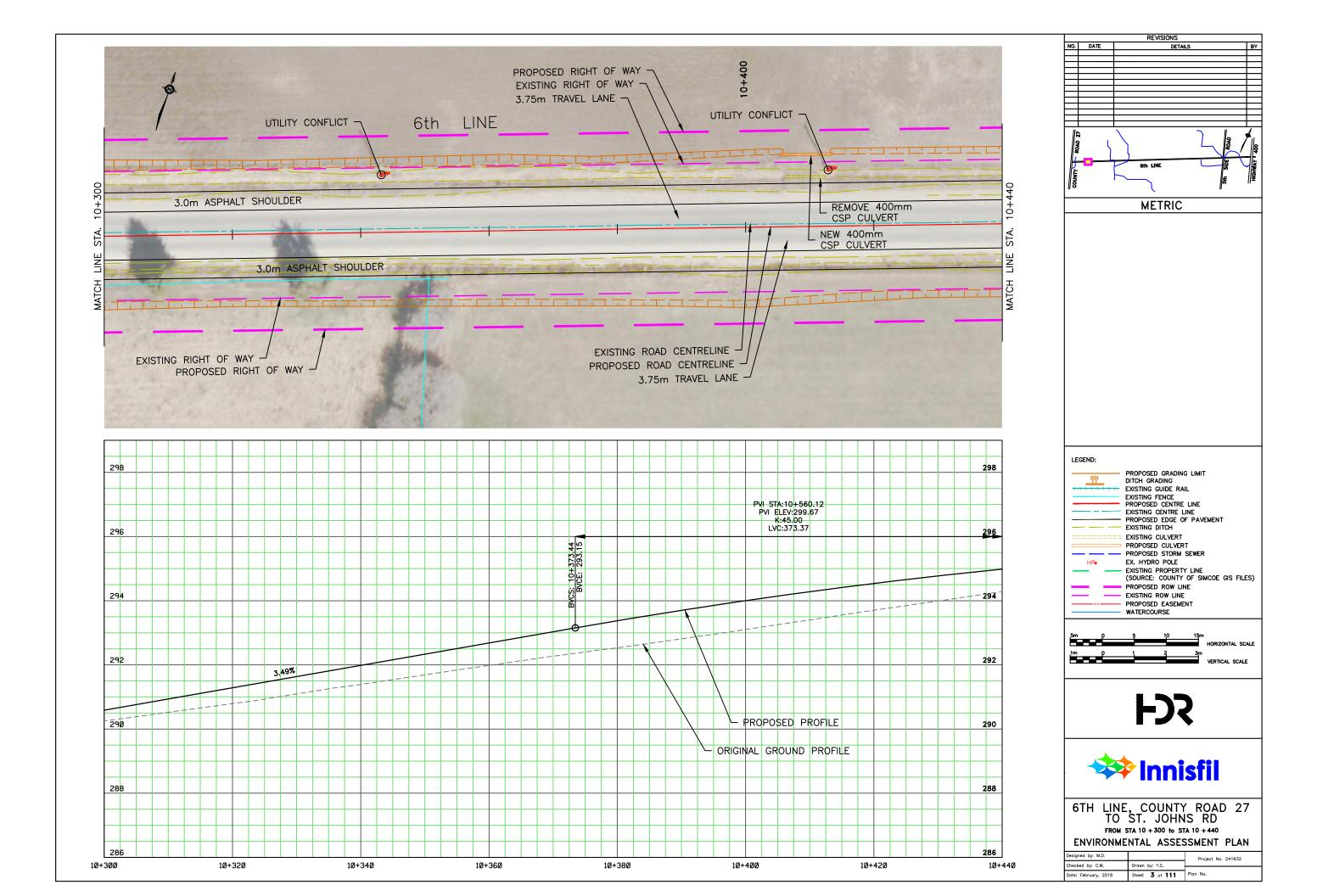
County Road 27 to St John's Road *Town of Innisfil, ON* 

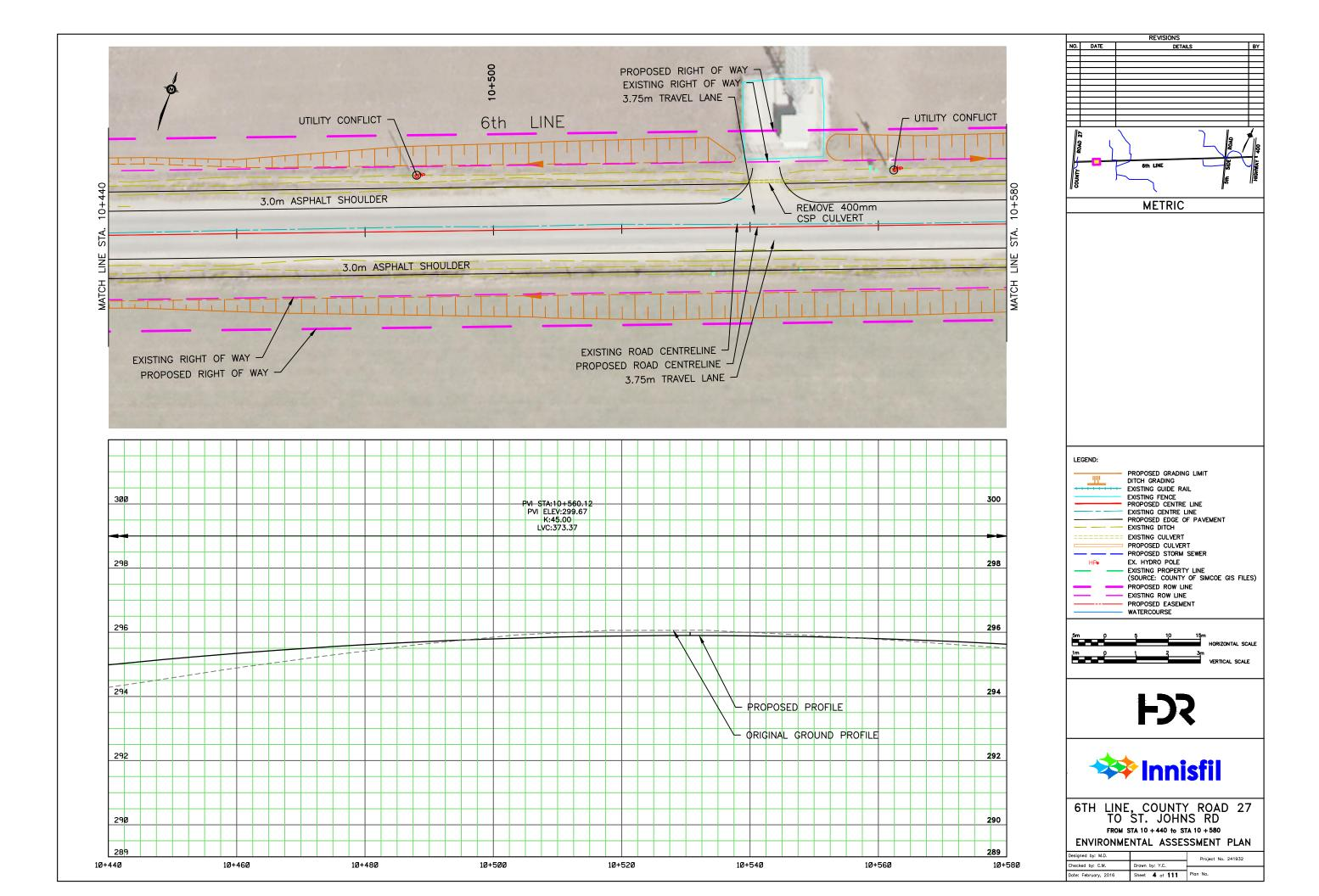
September 6, 2016

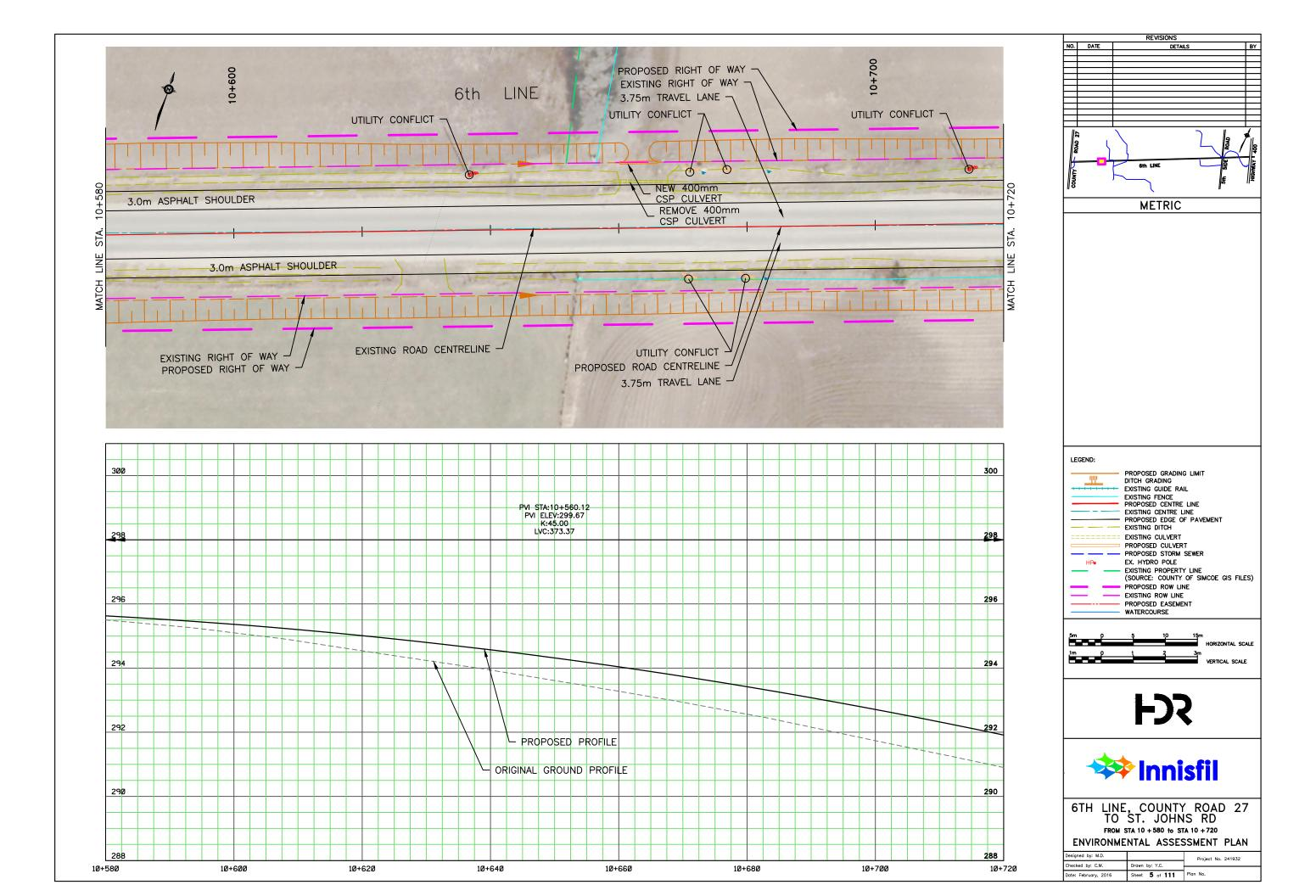
## APPENDIX N: CONCEPTUAL DESIGN PLATES

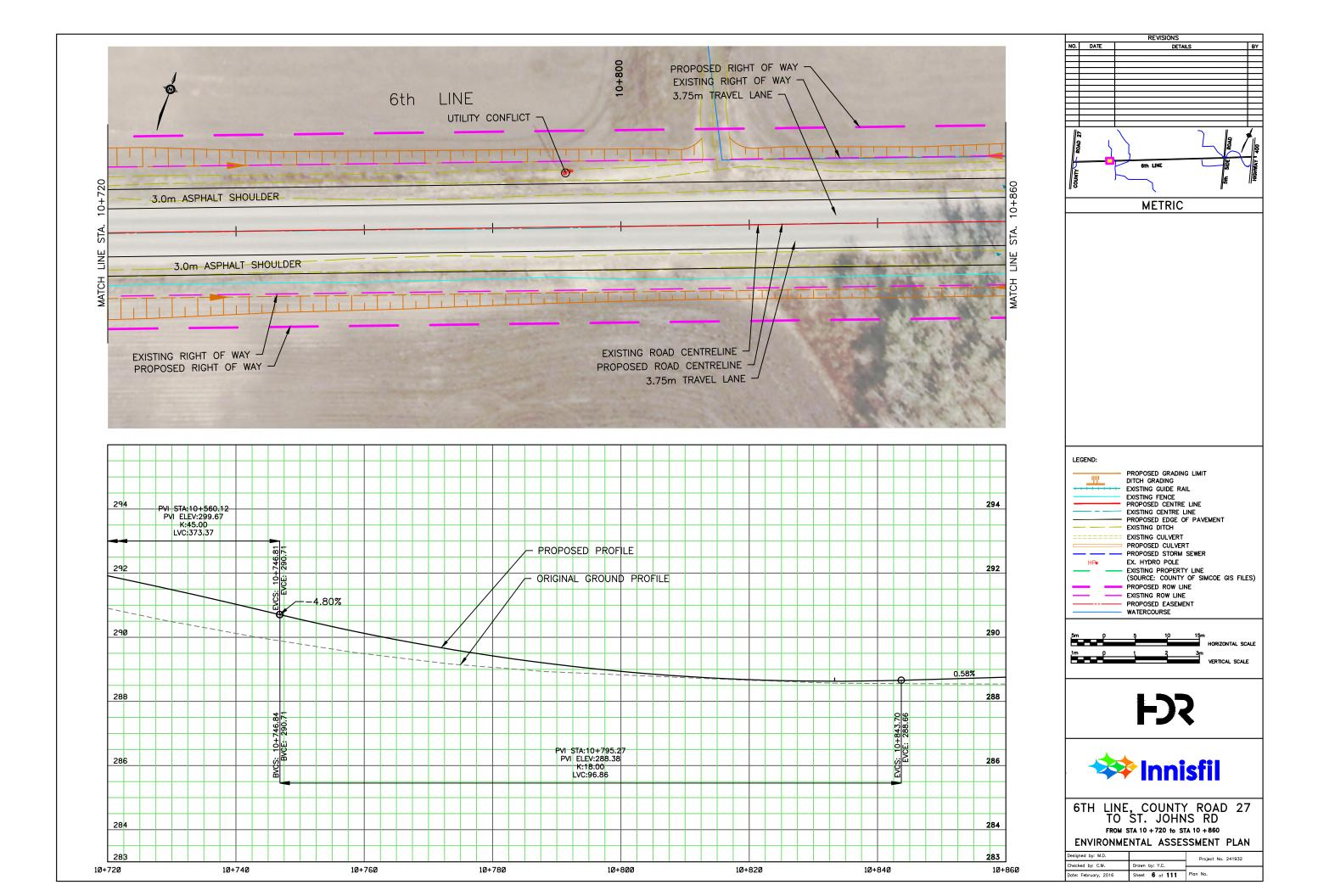


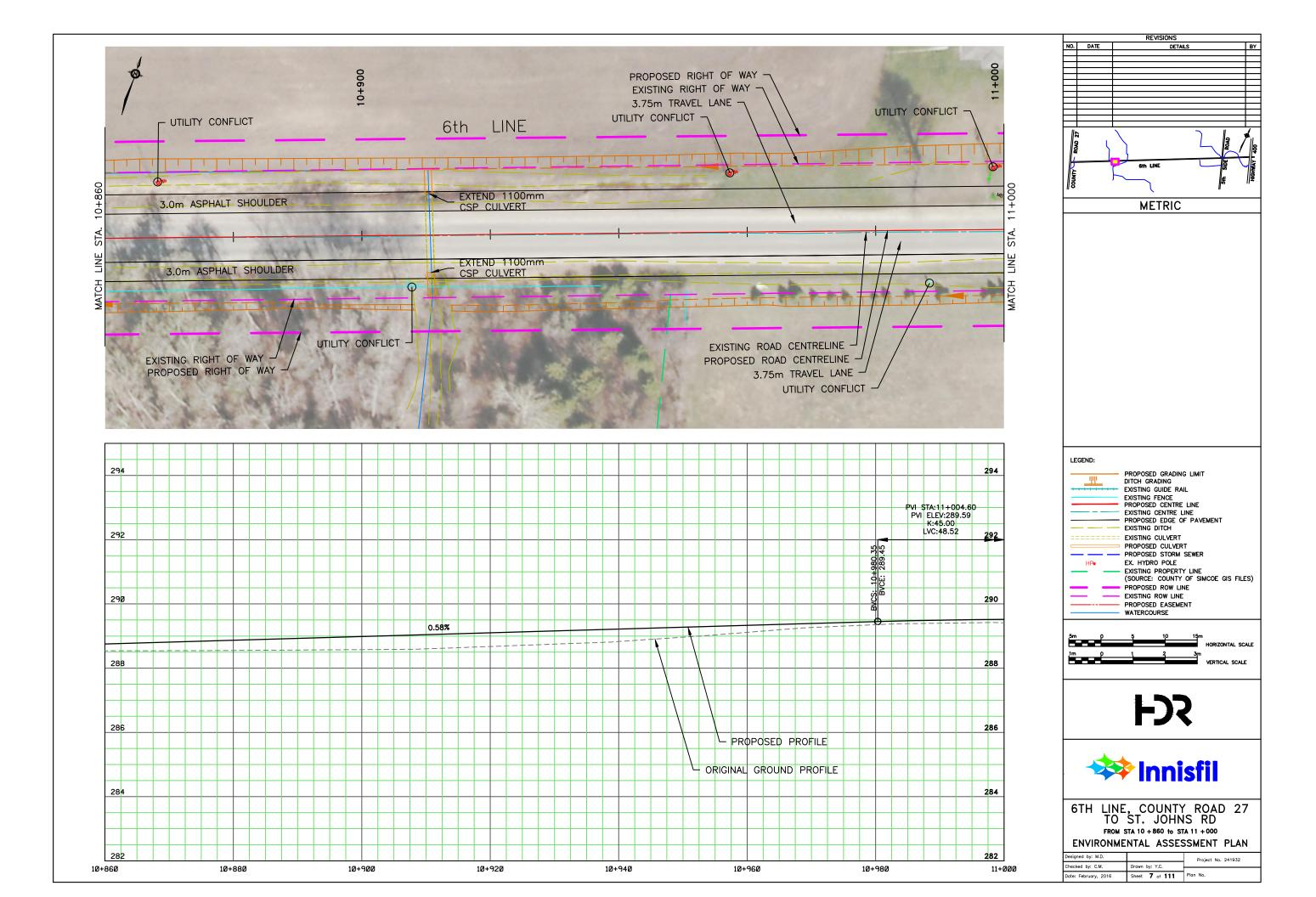


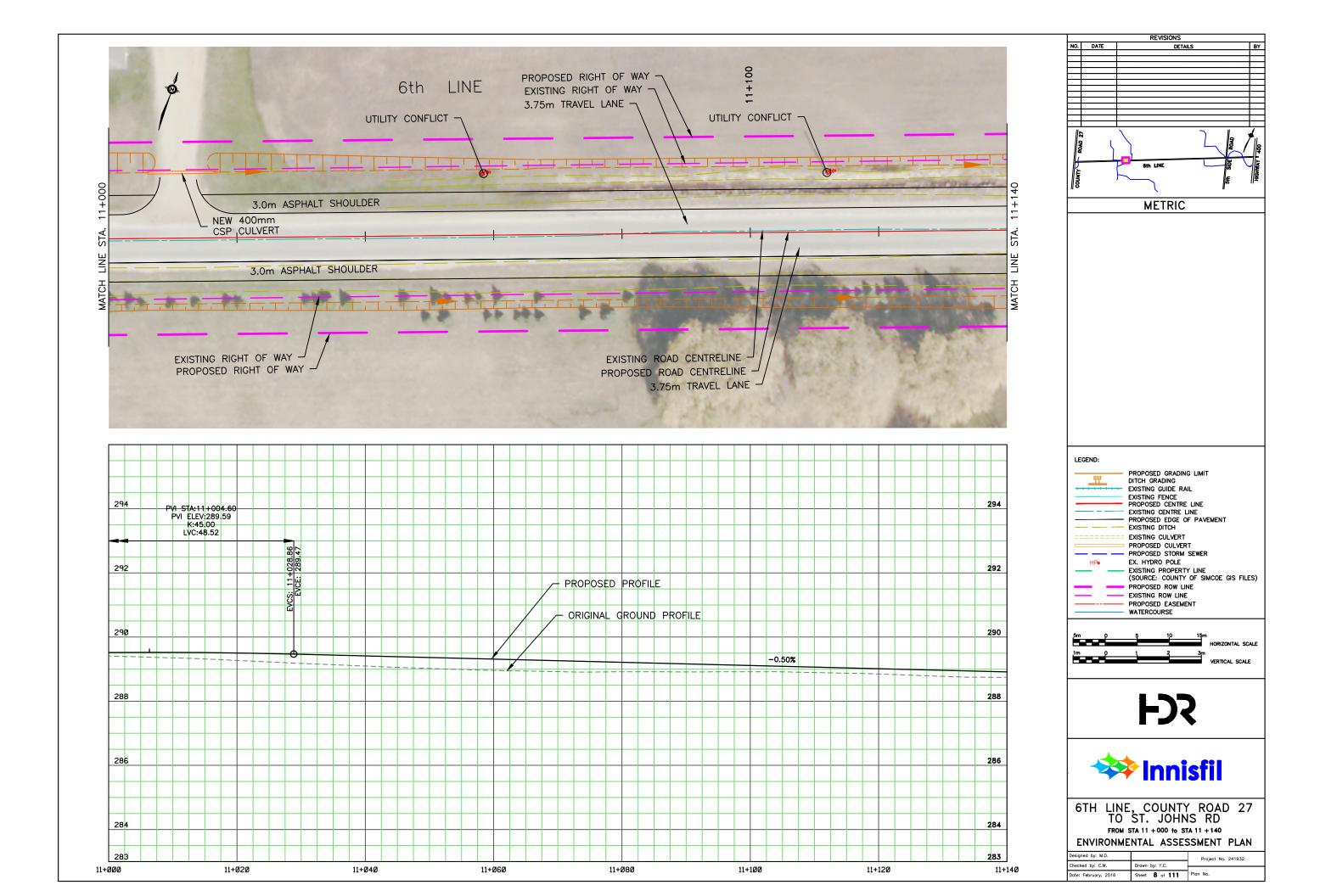


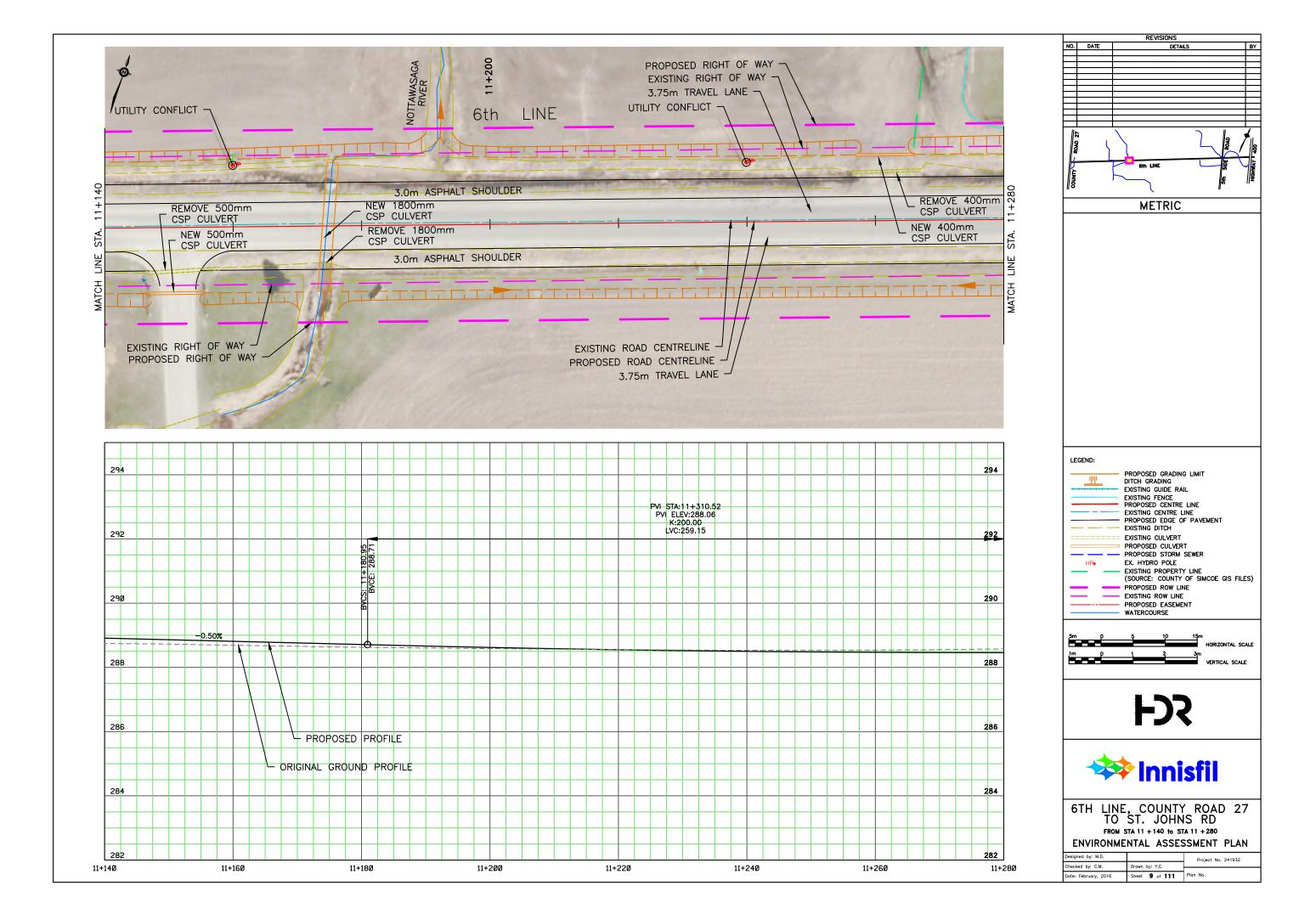


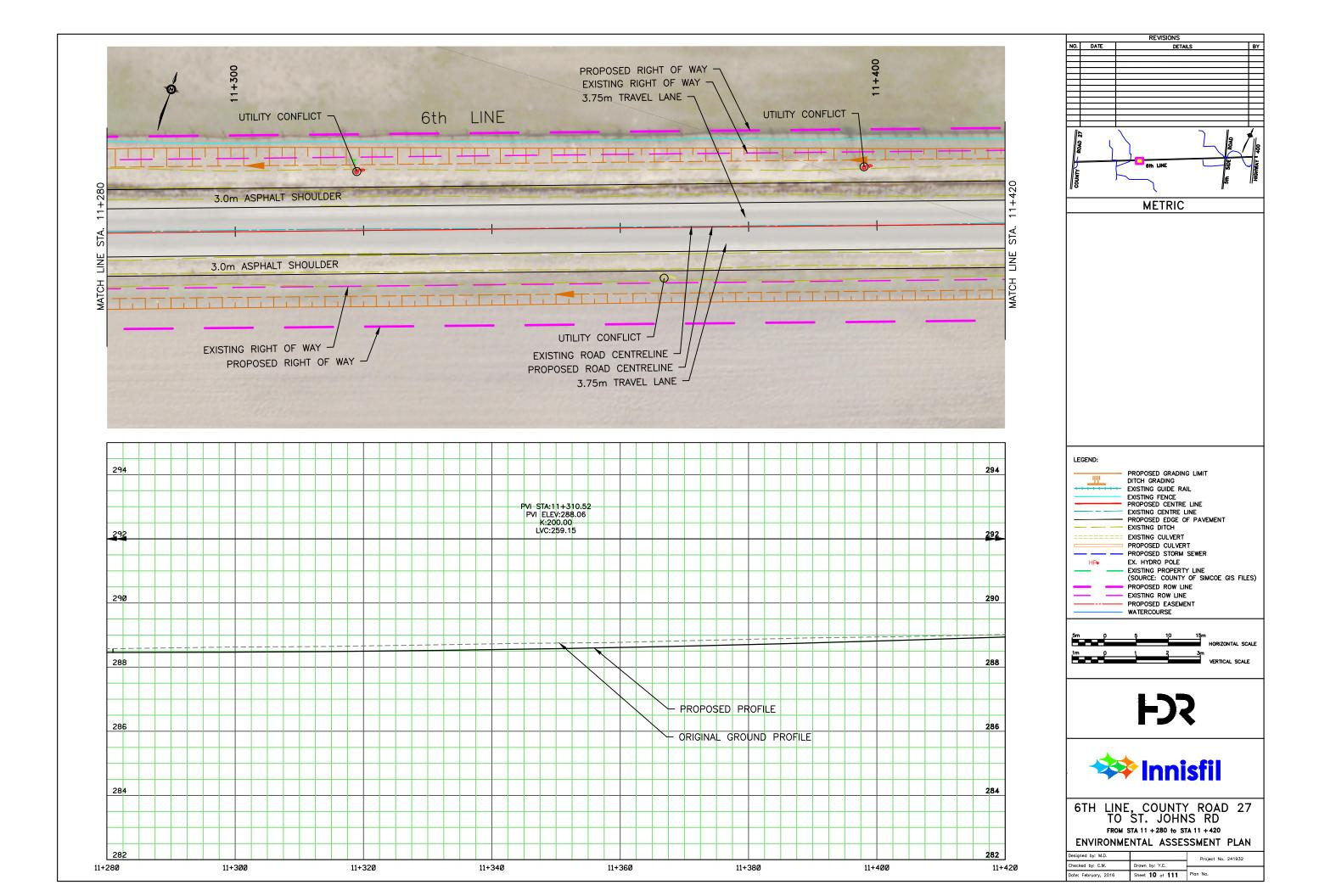


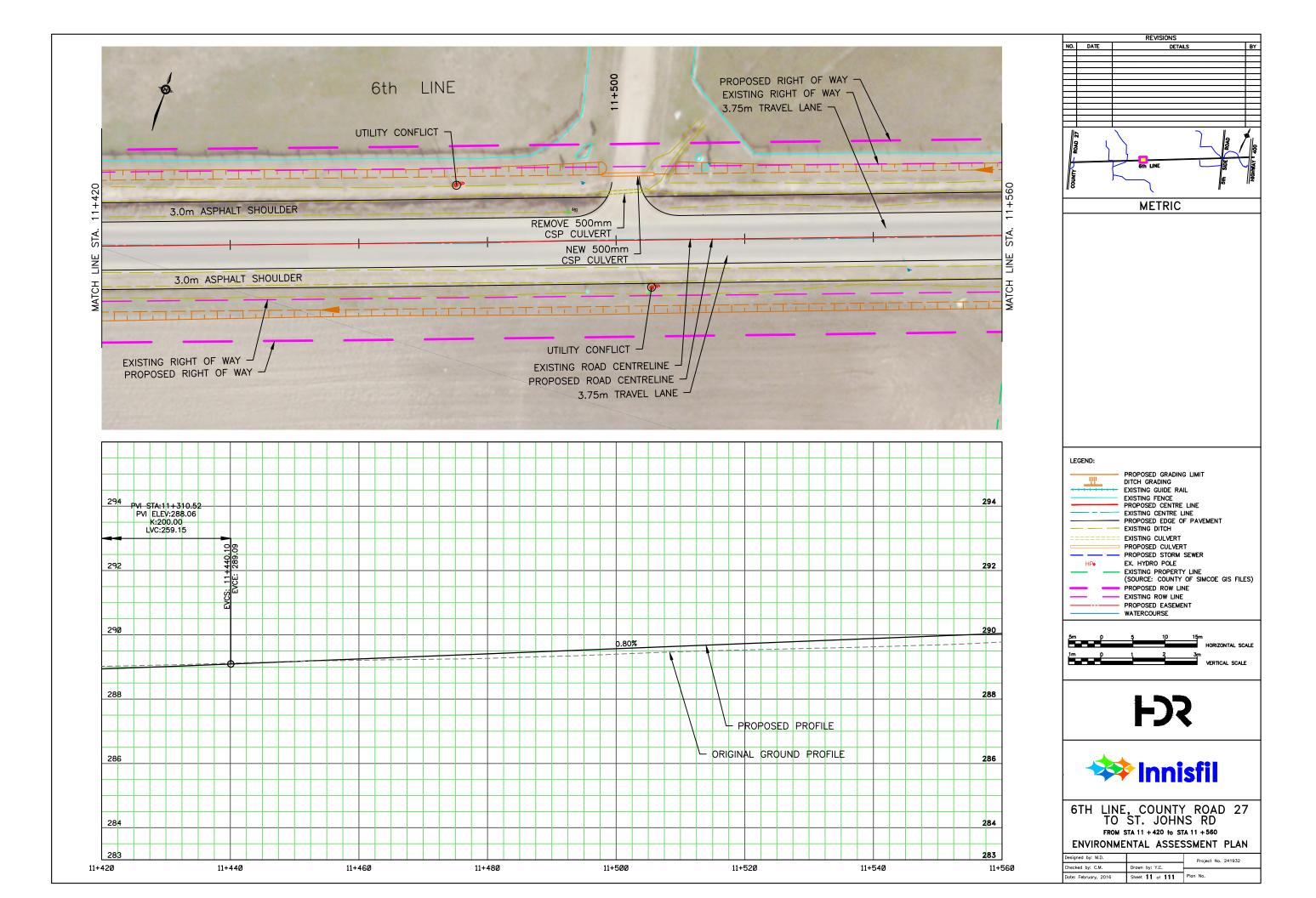


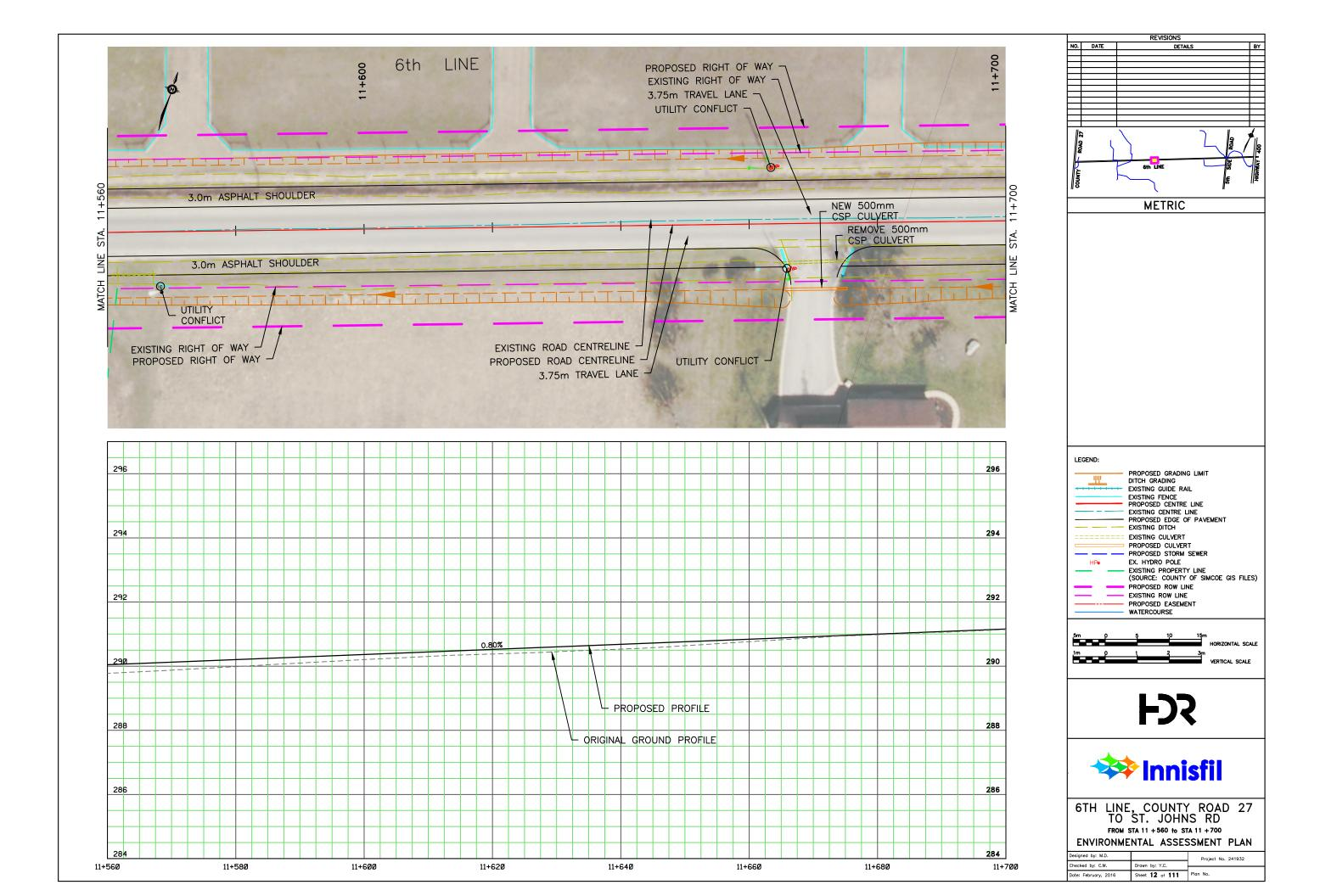


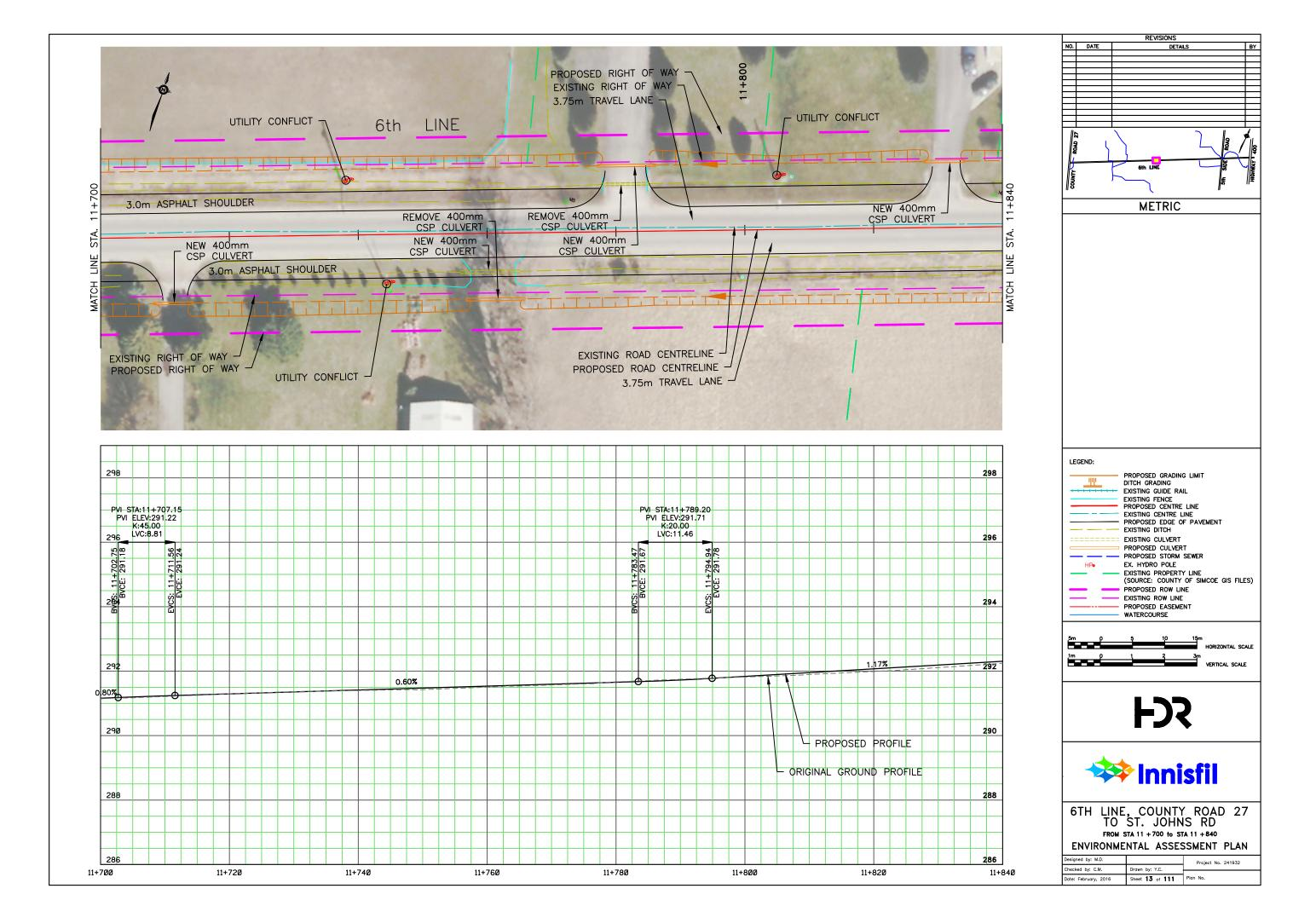


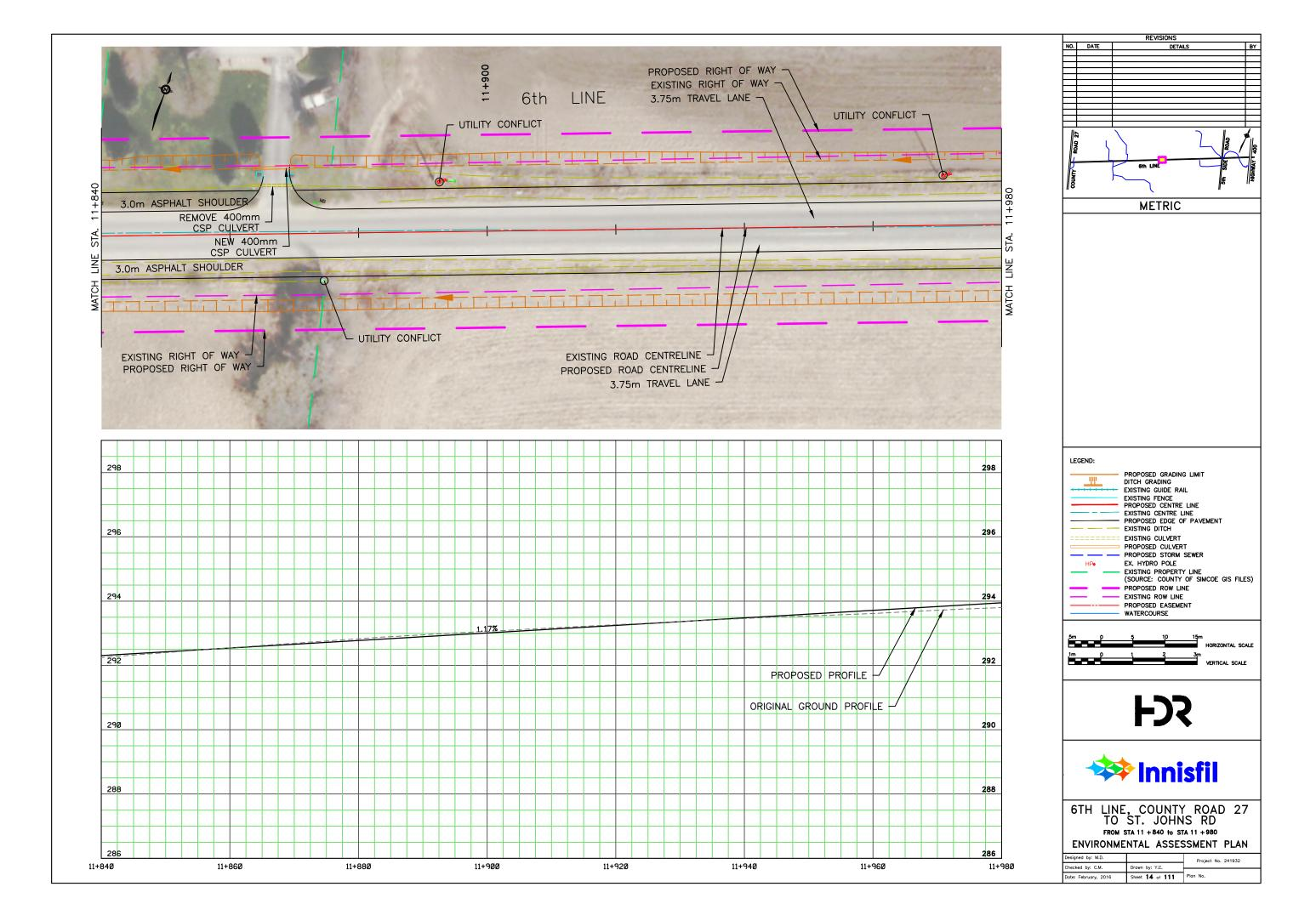


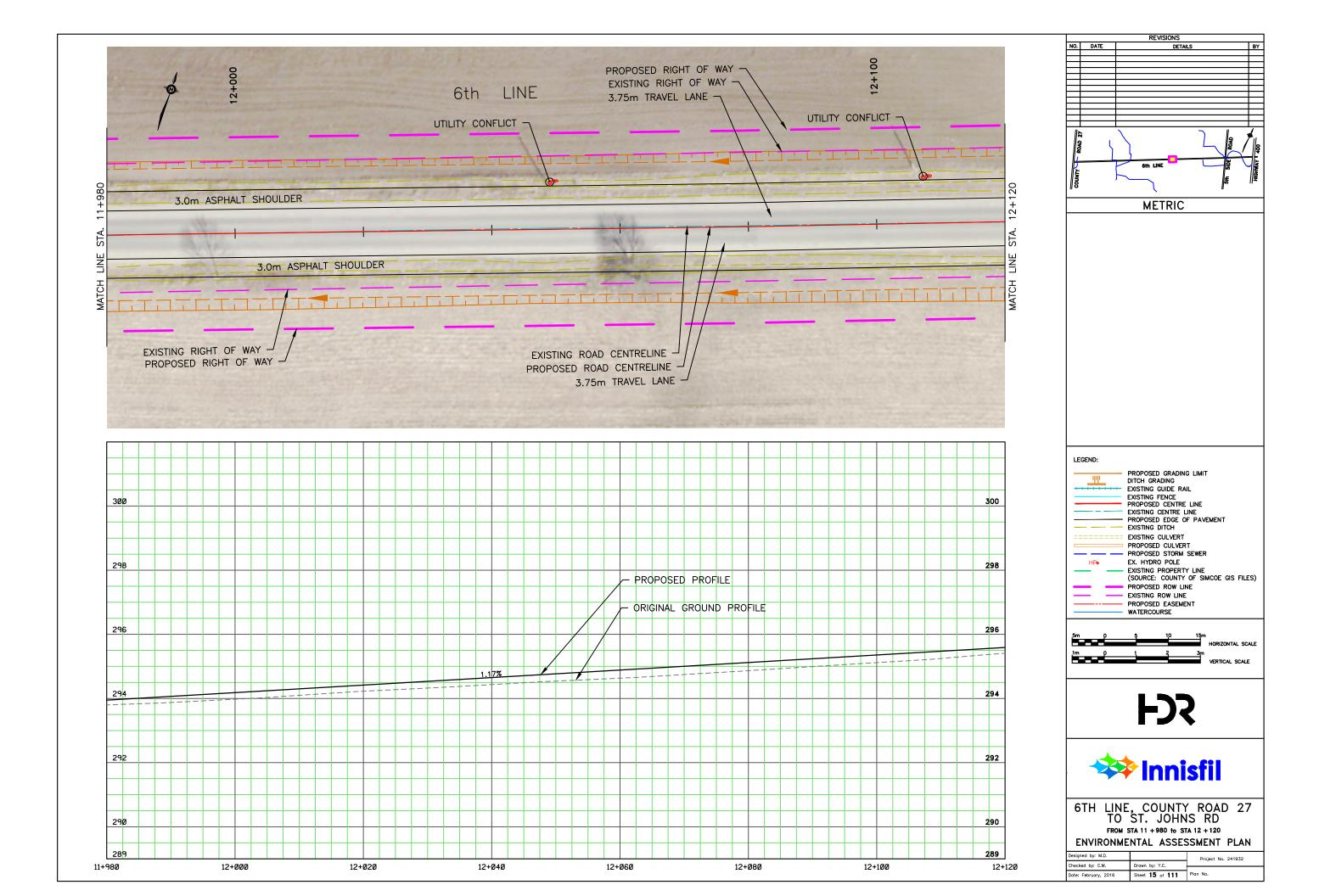


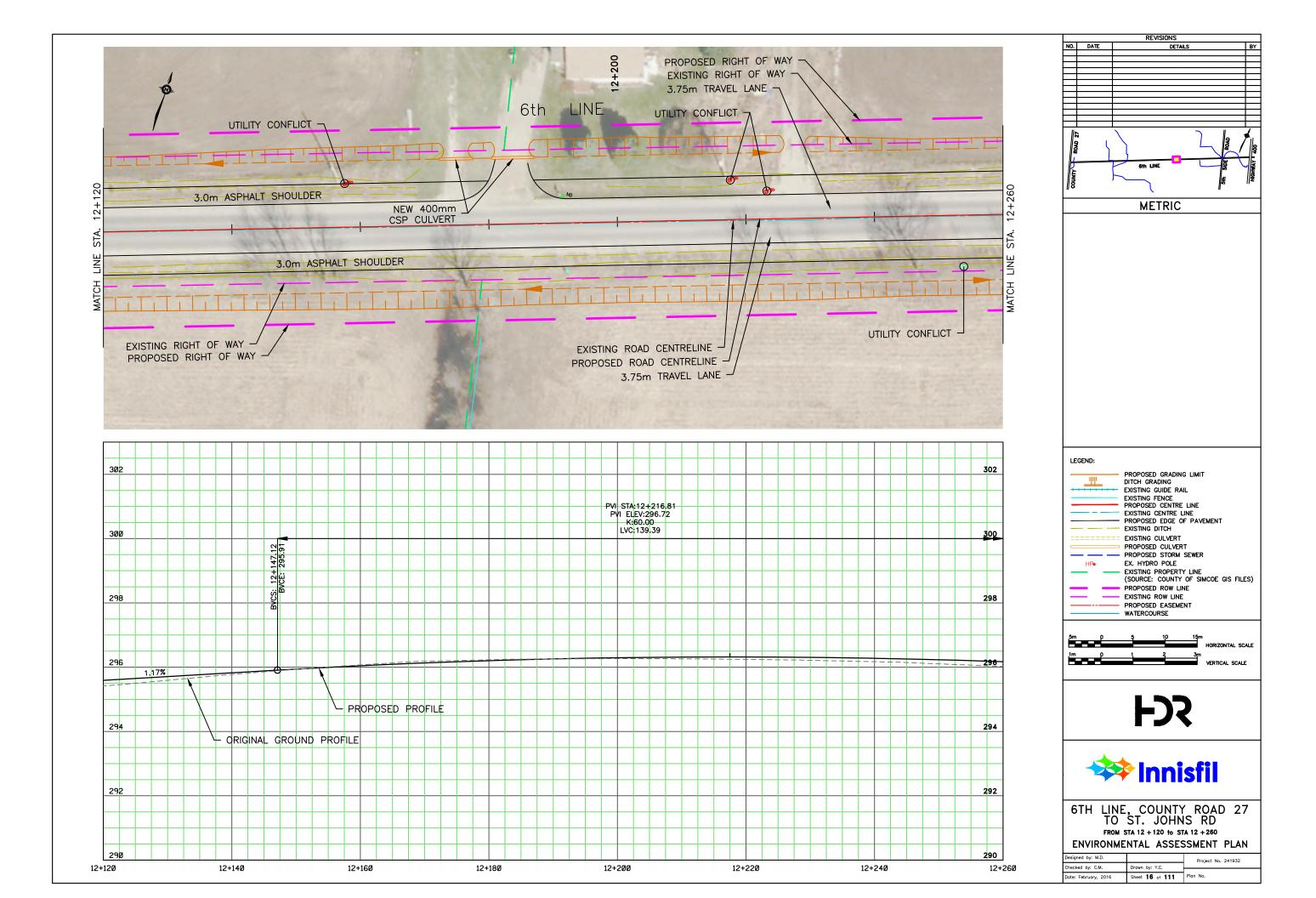


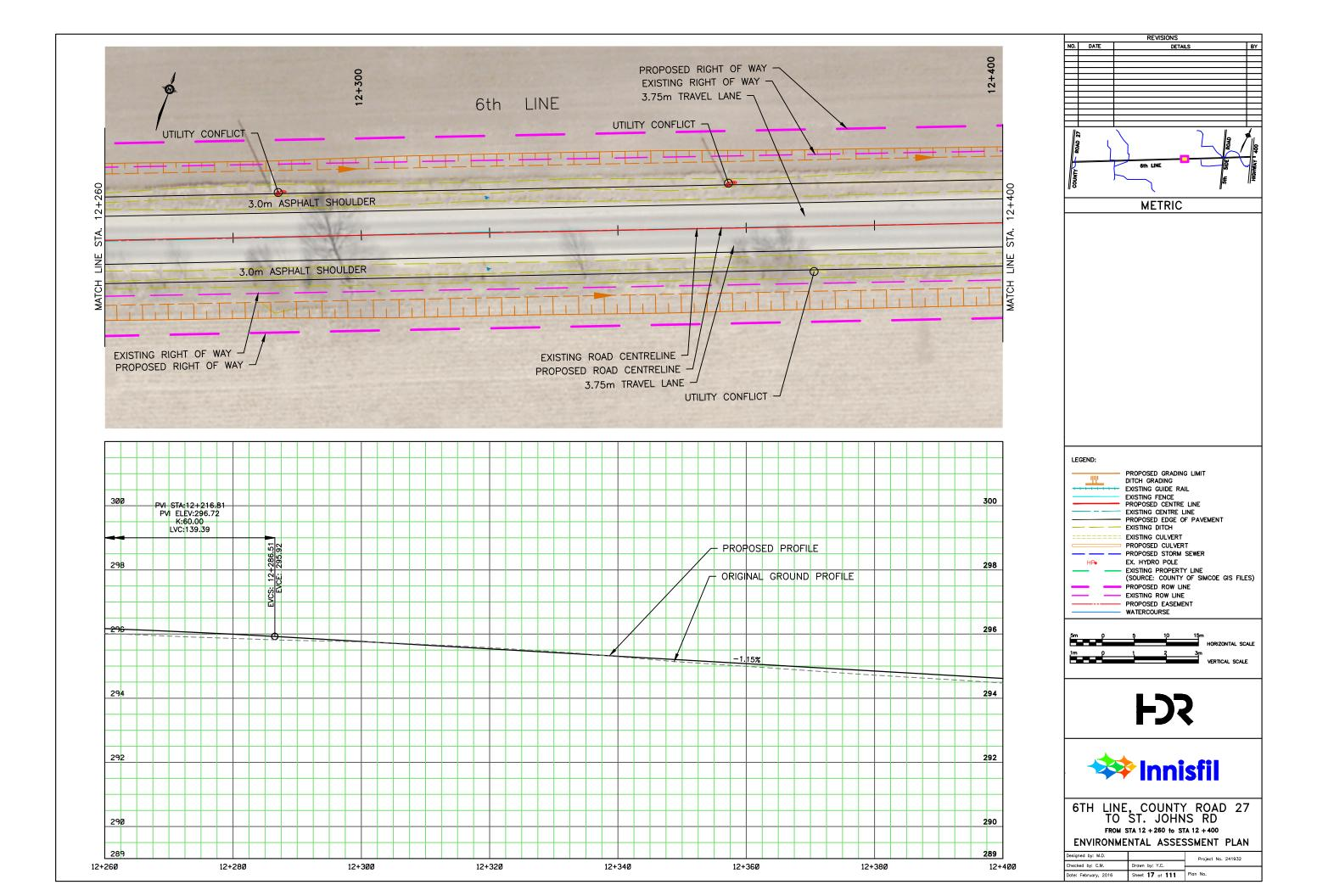


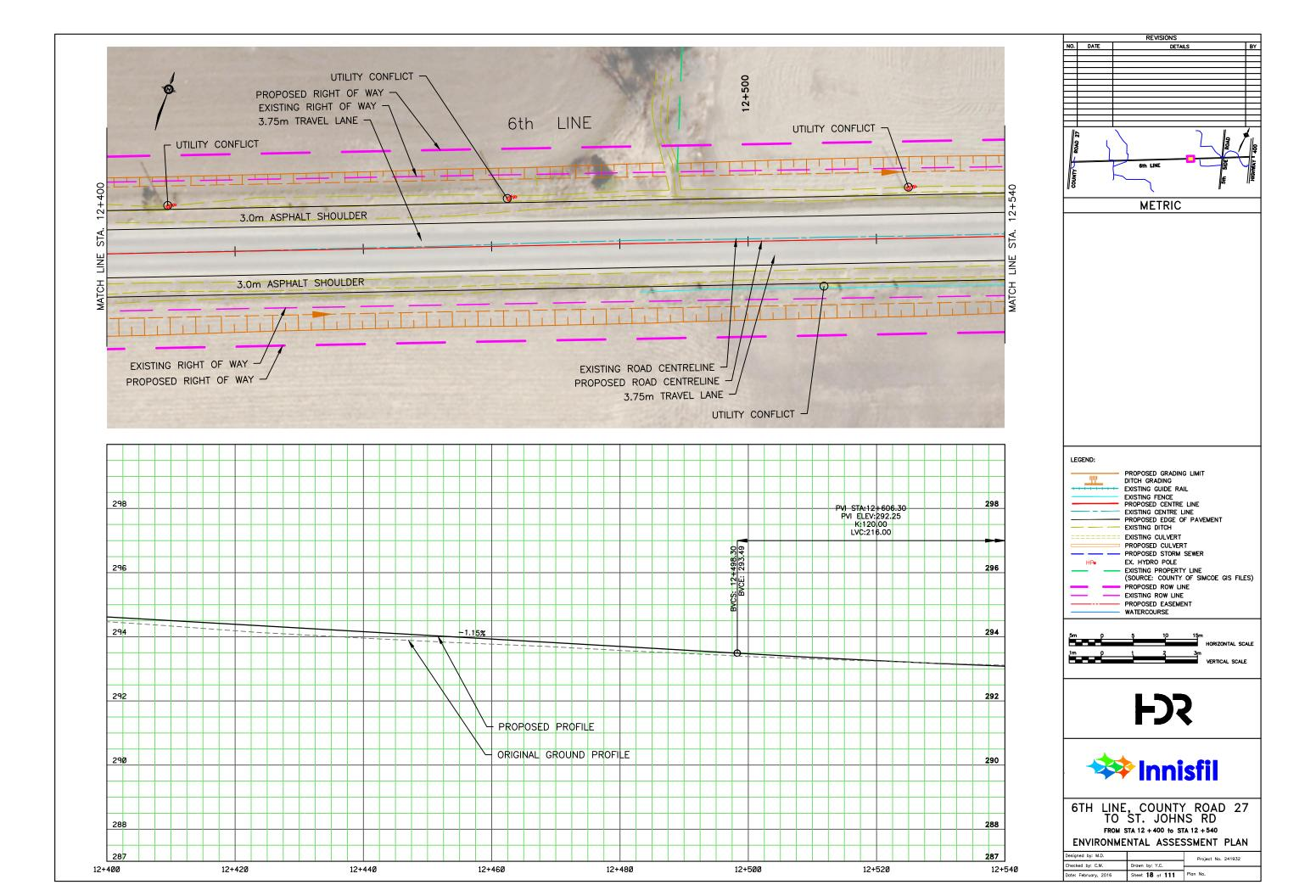


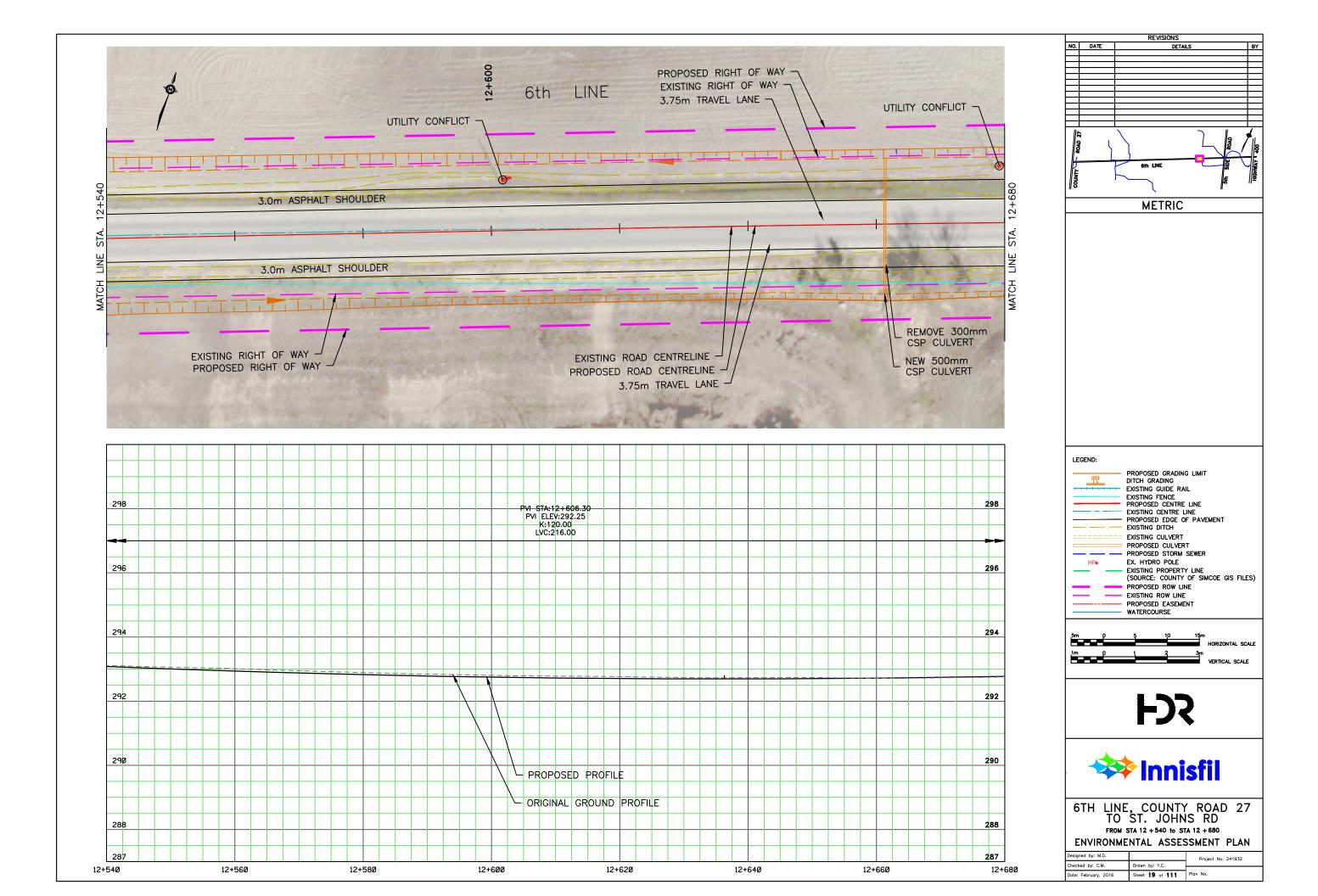


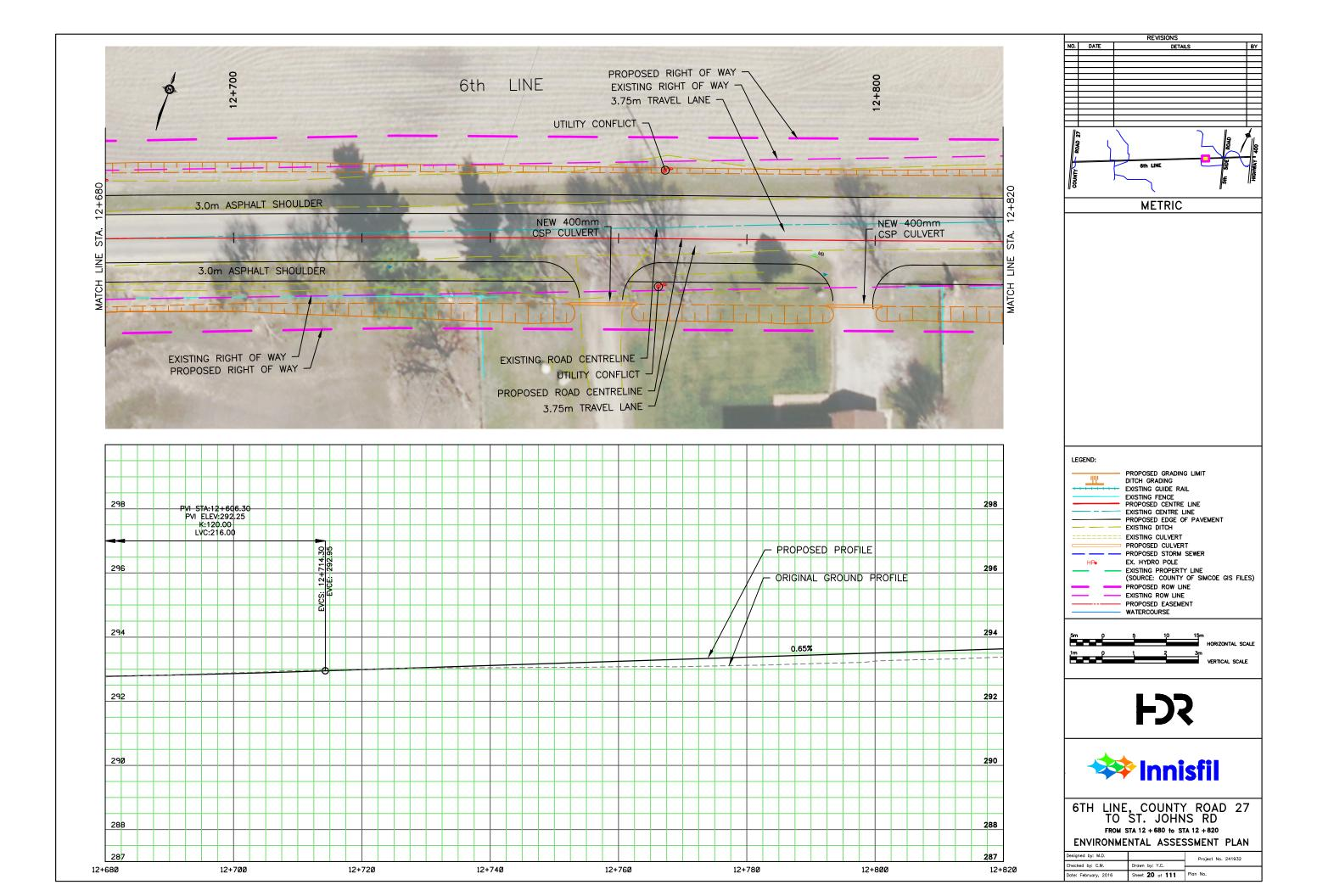


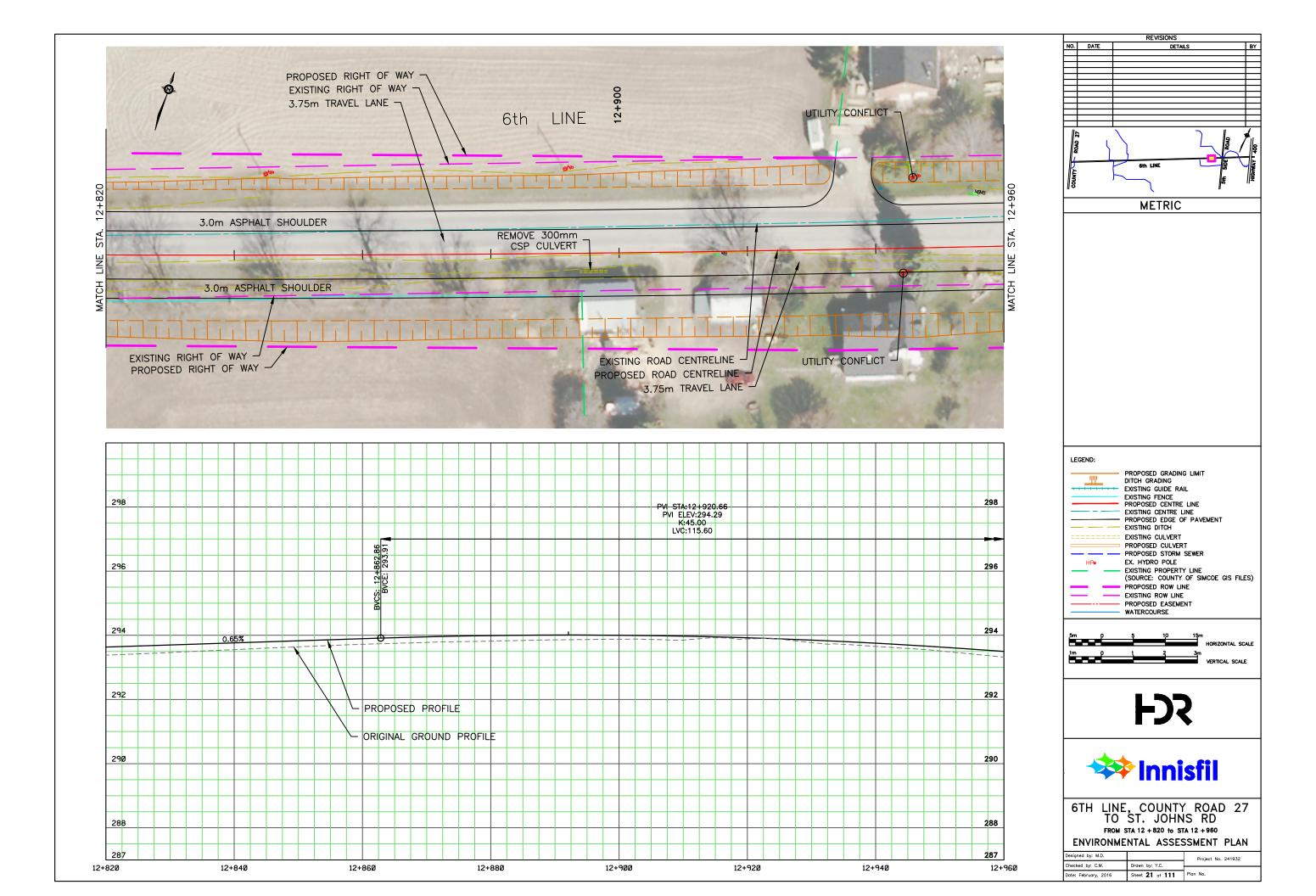


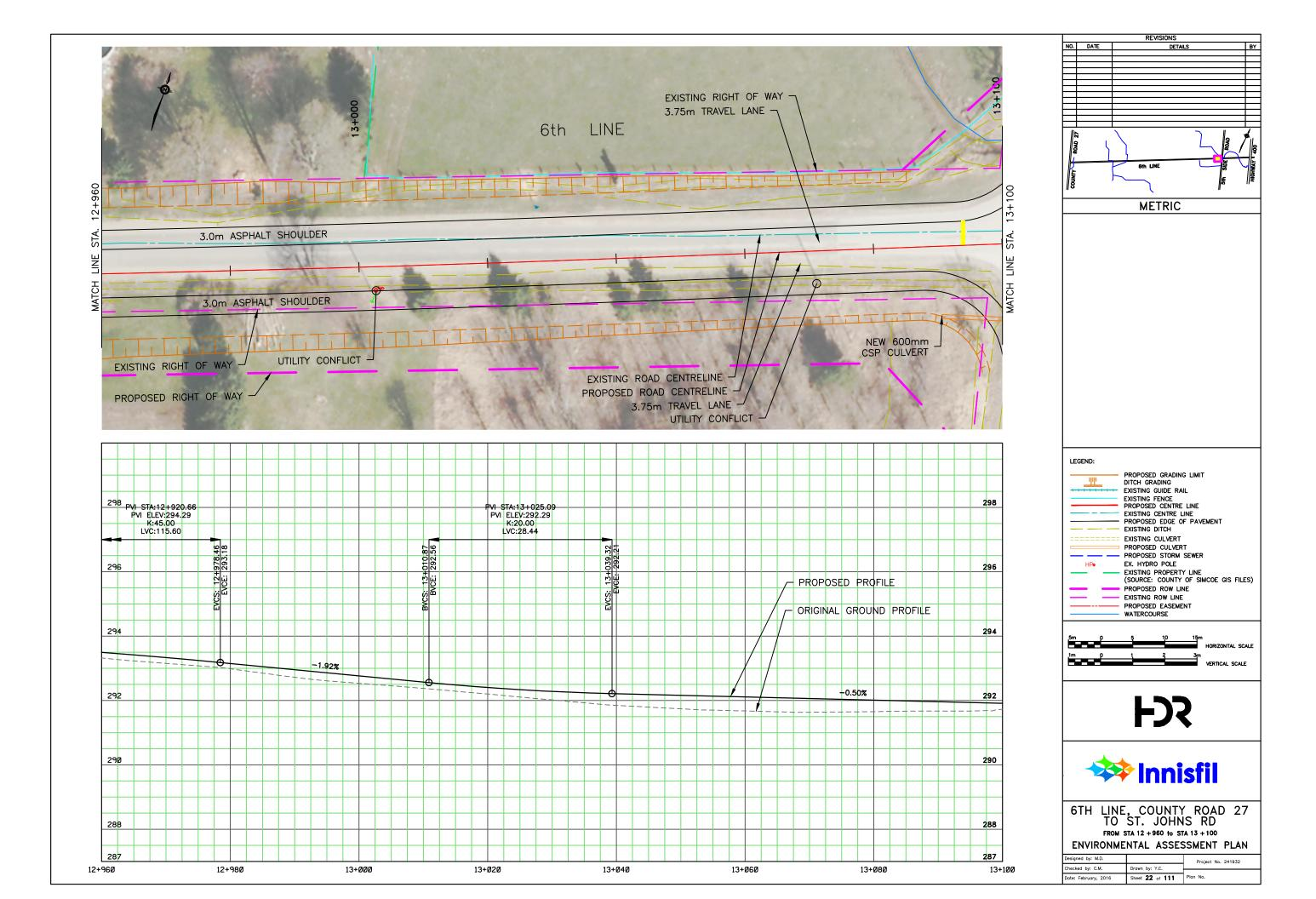


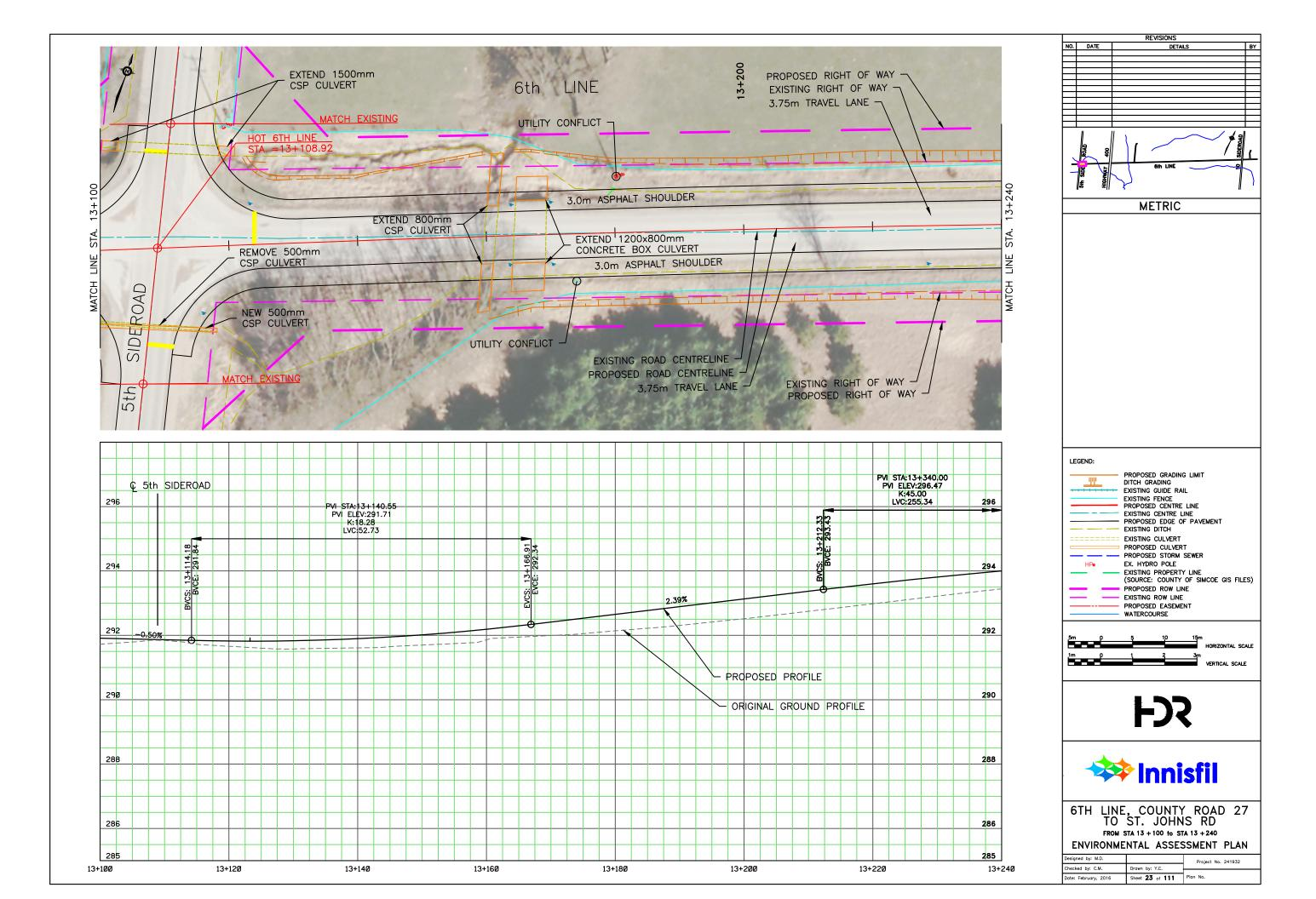


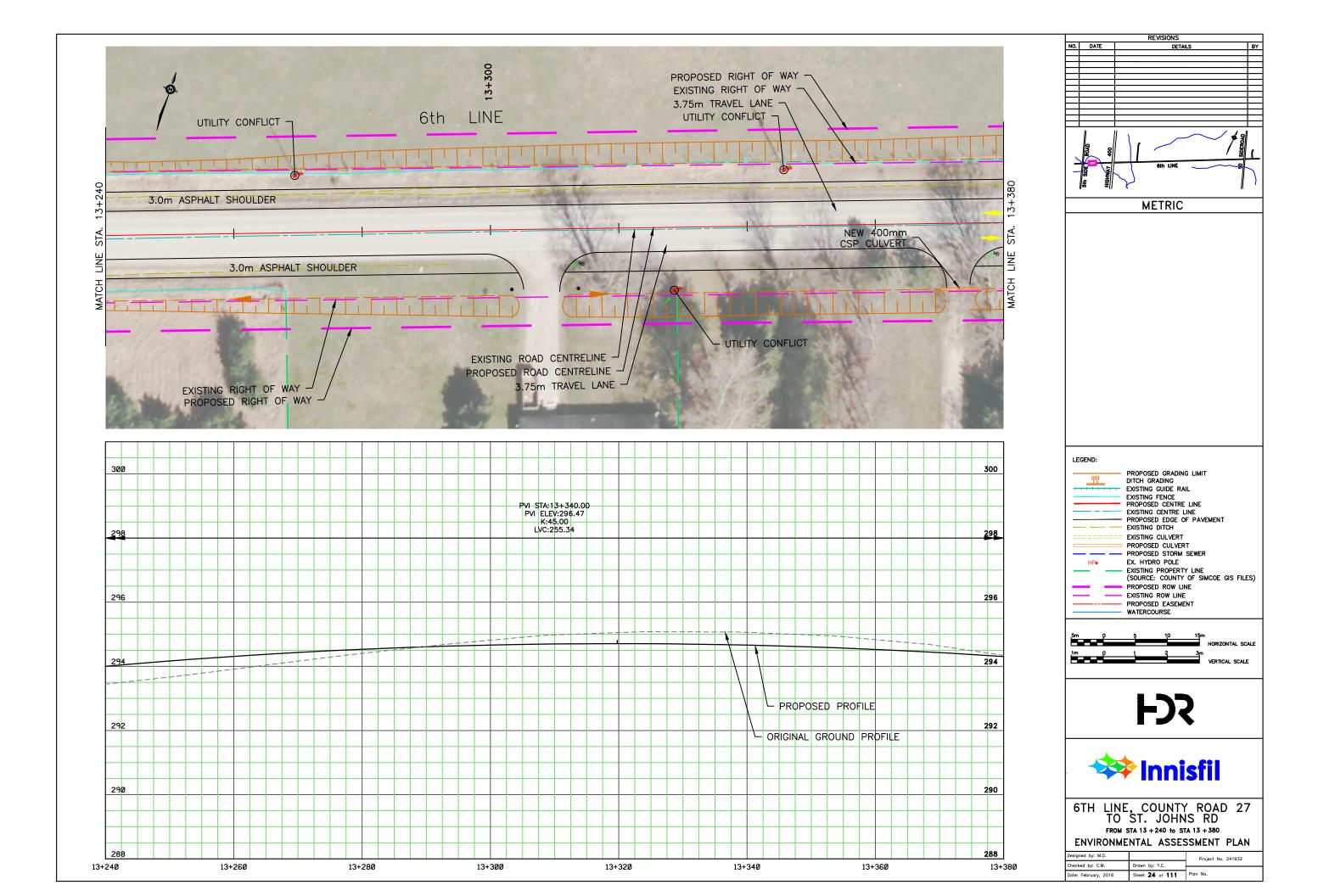


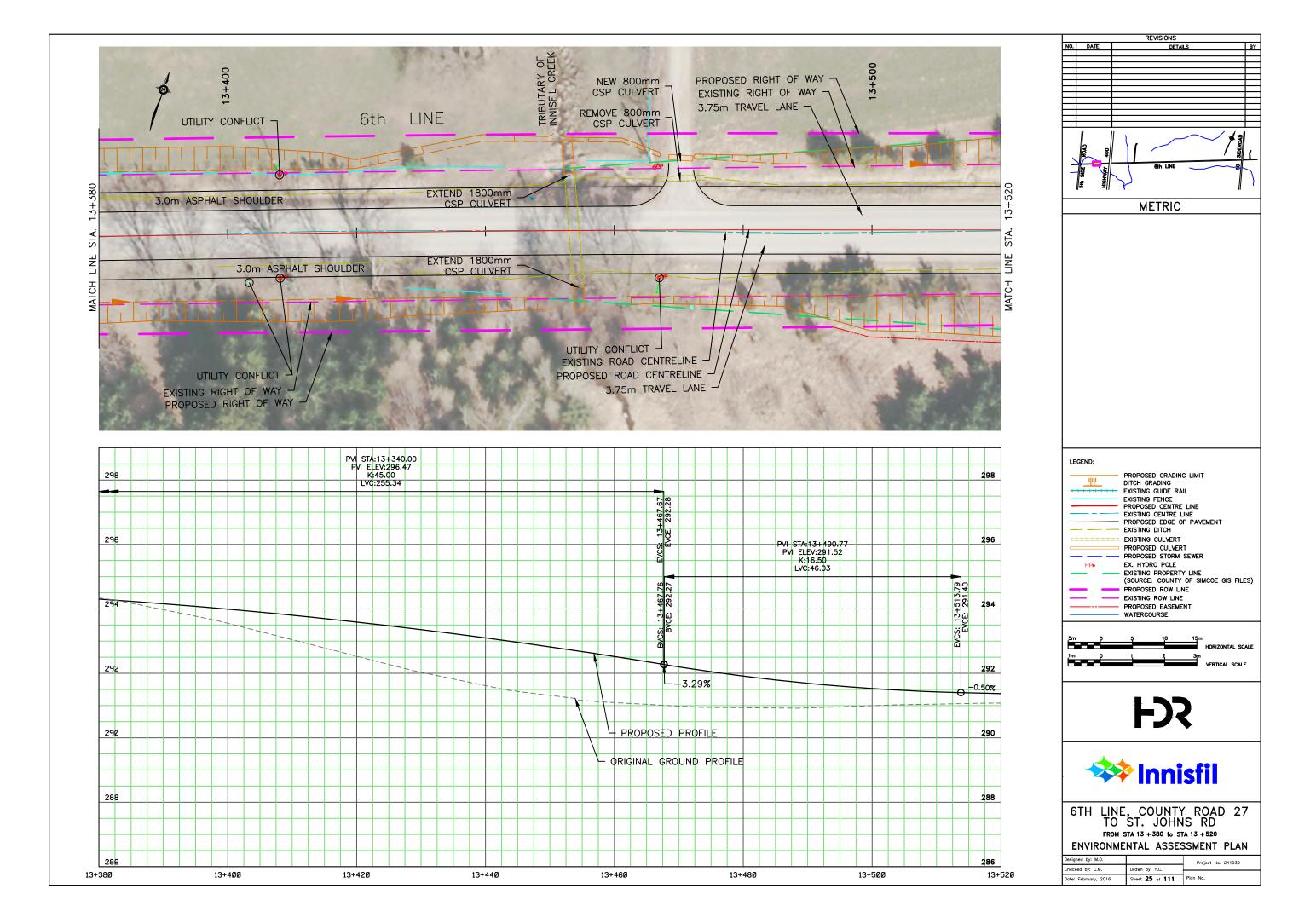





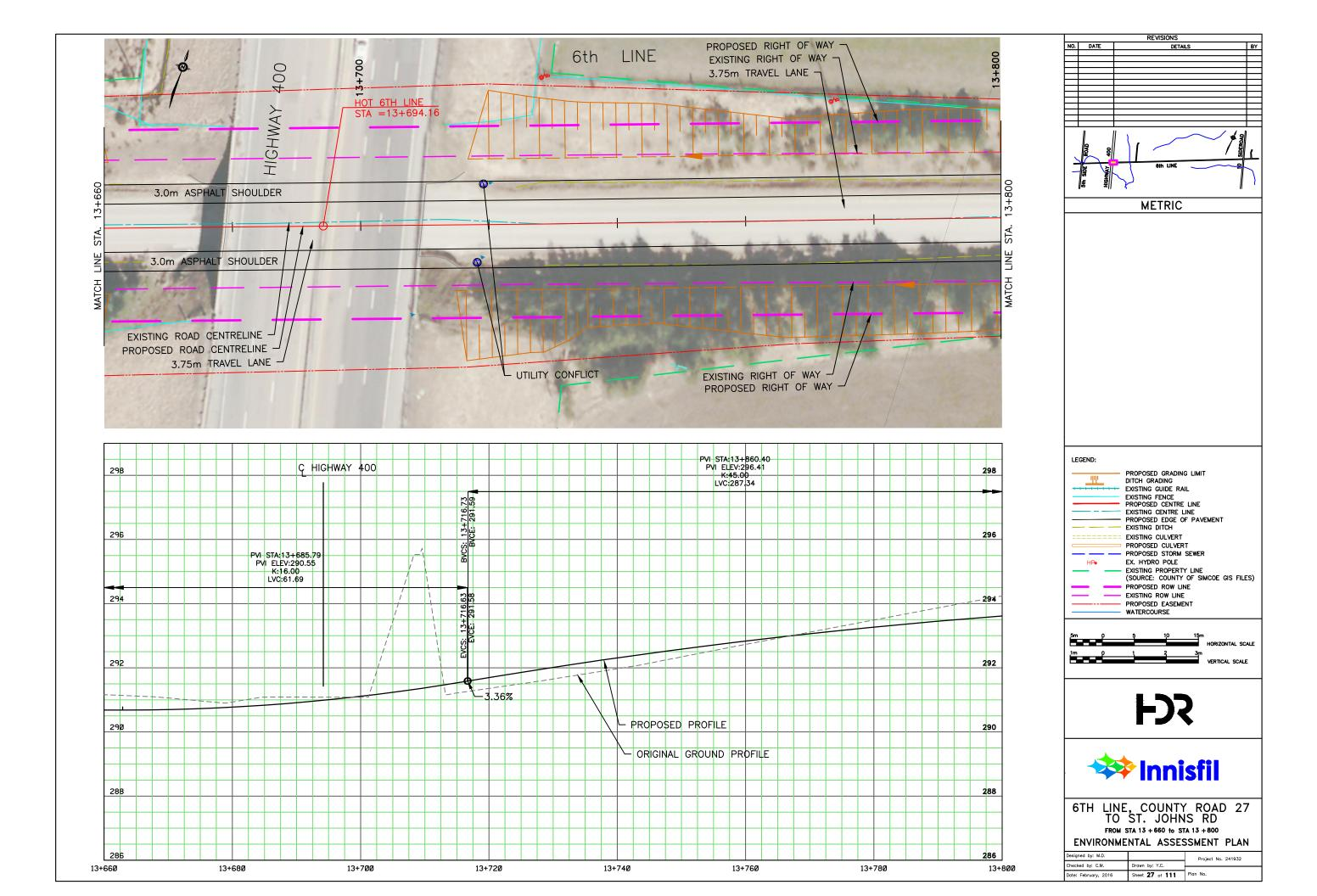


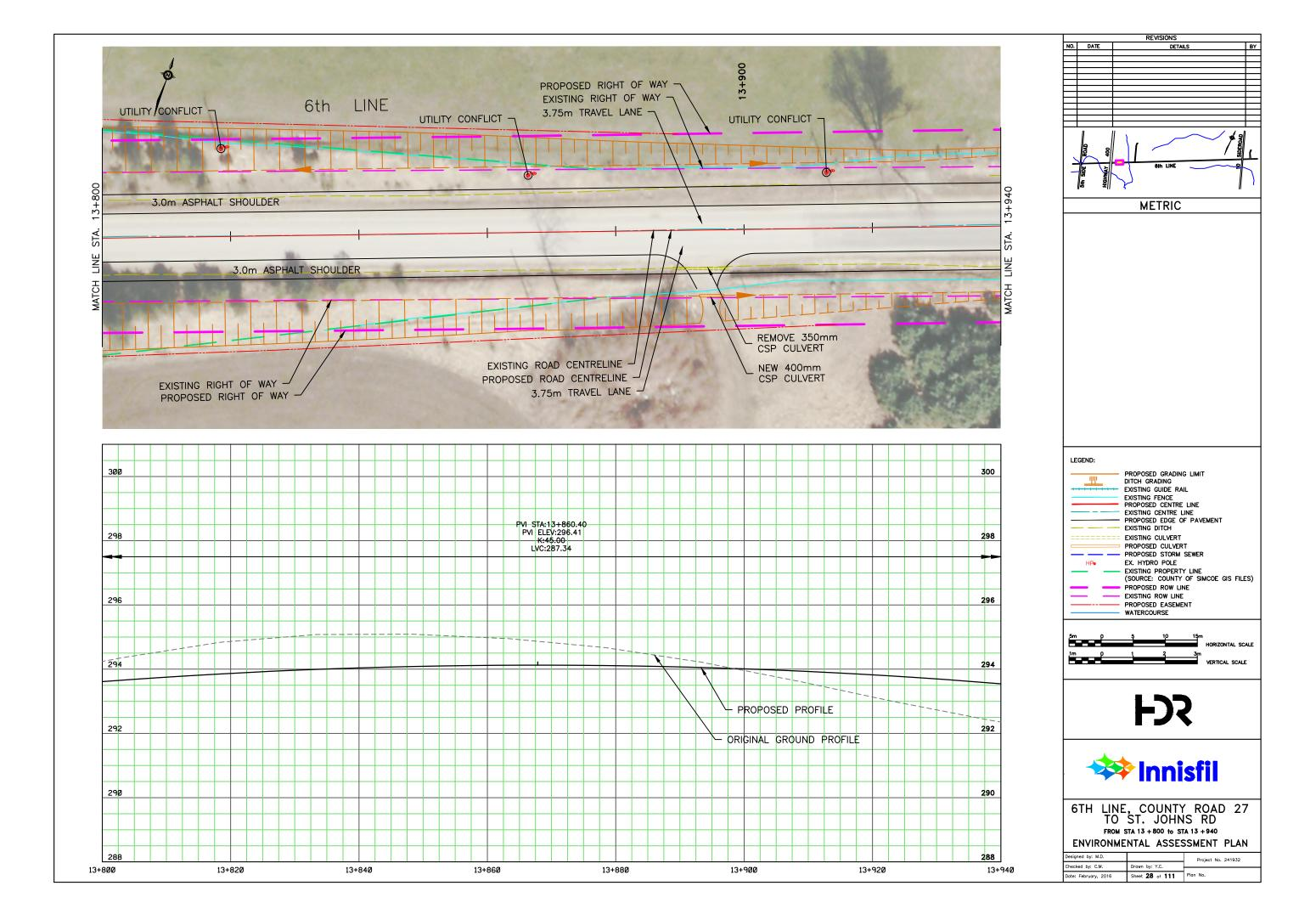


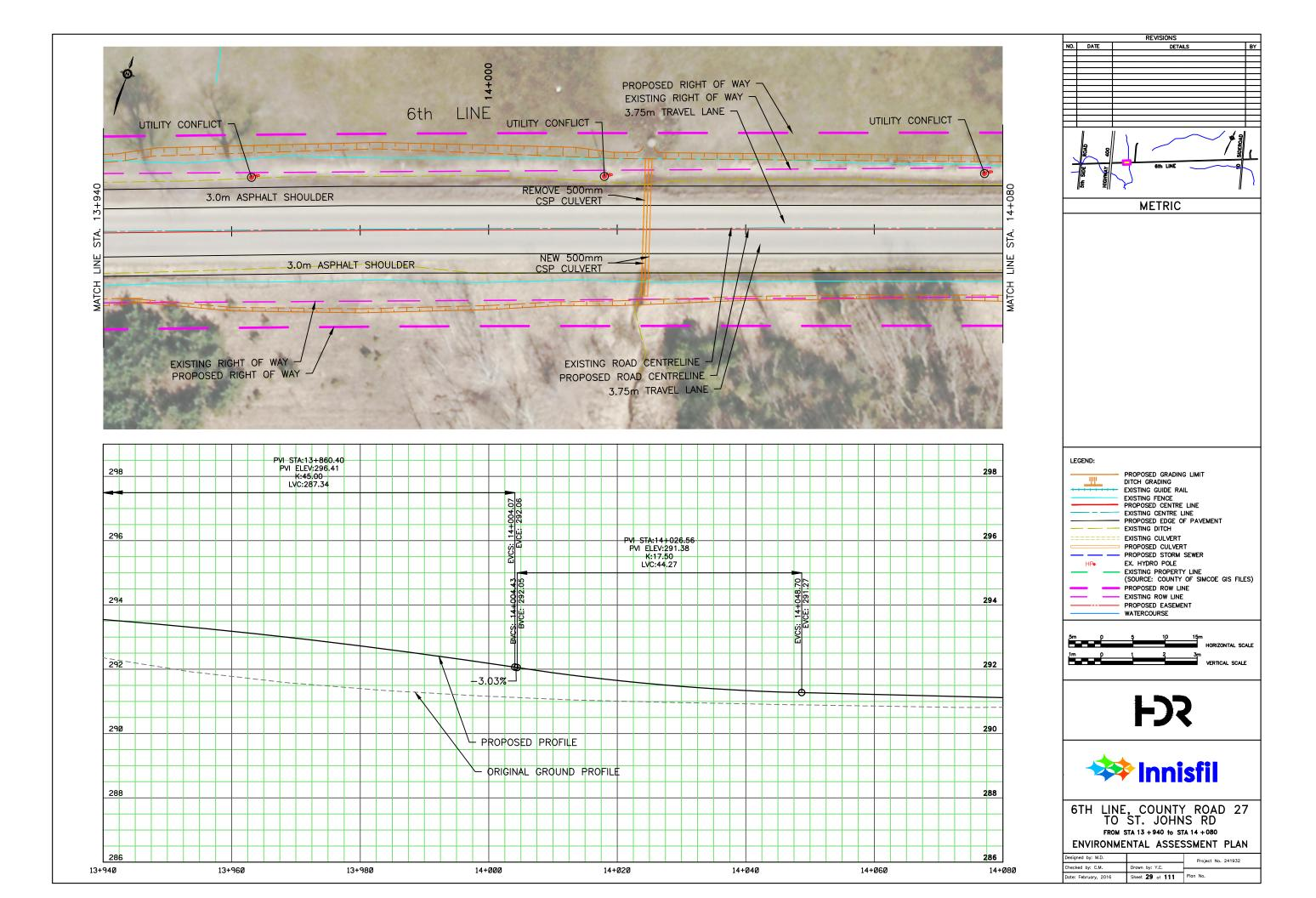


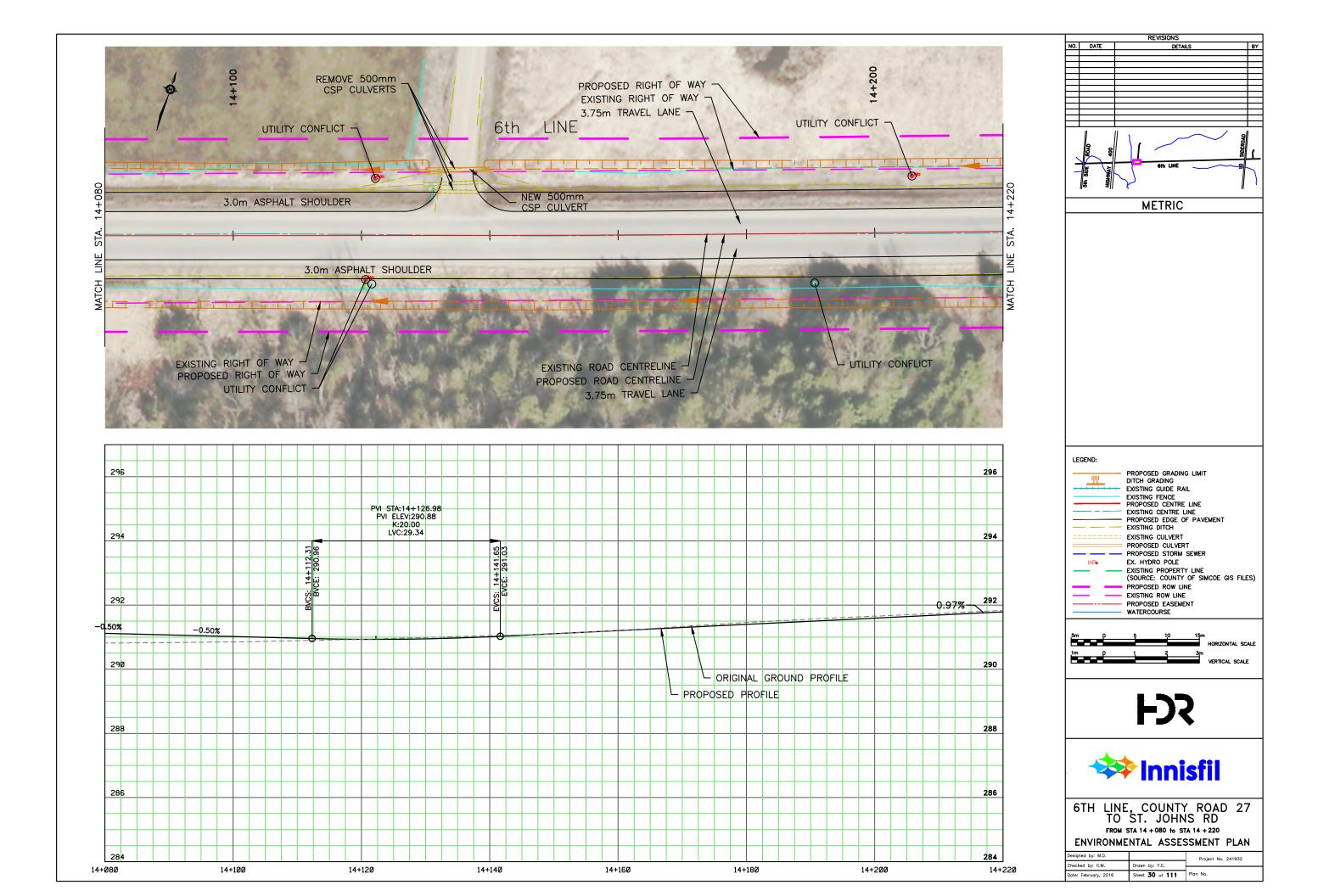


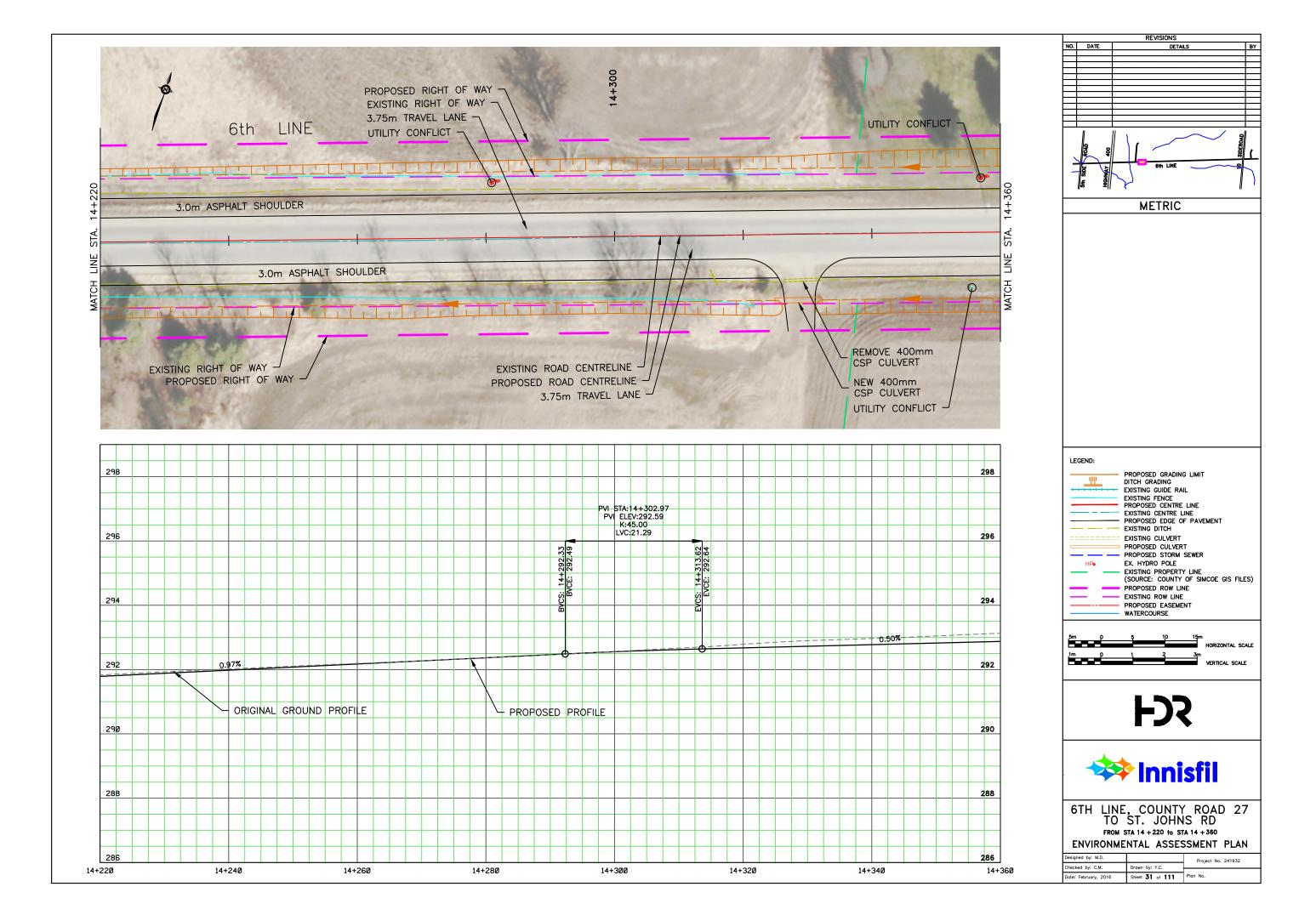





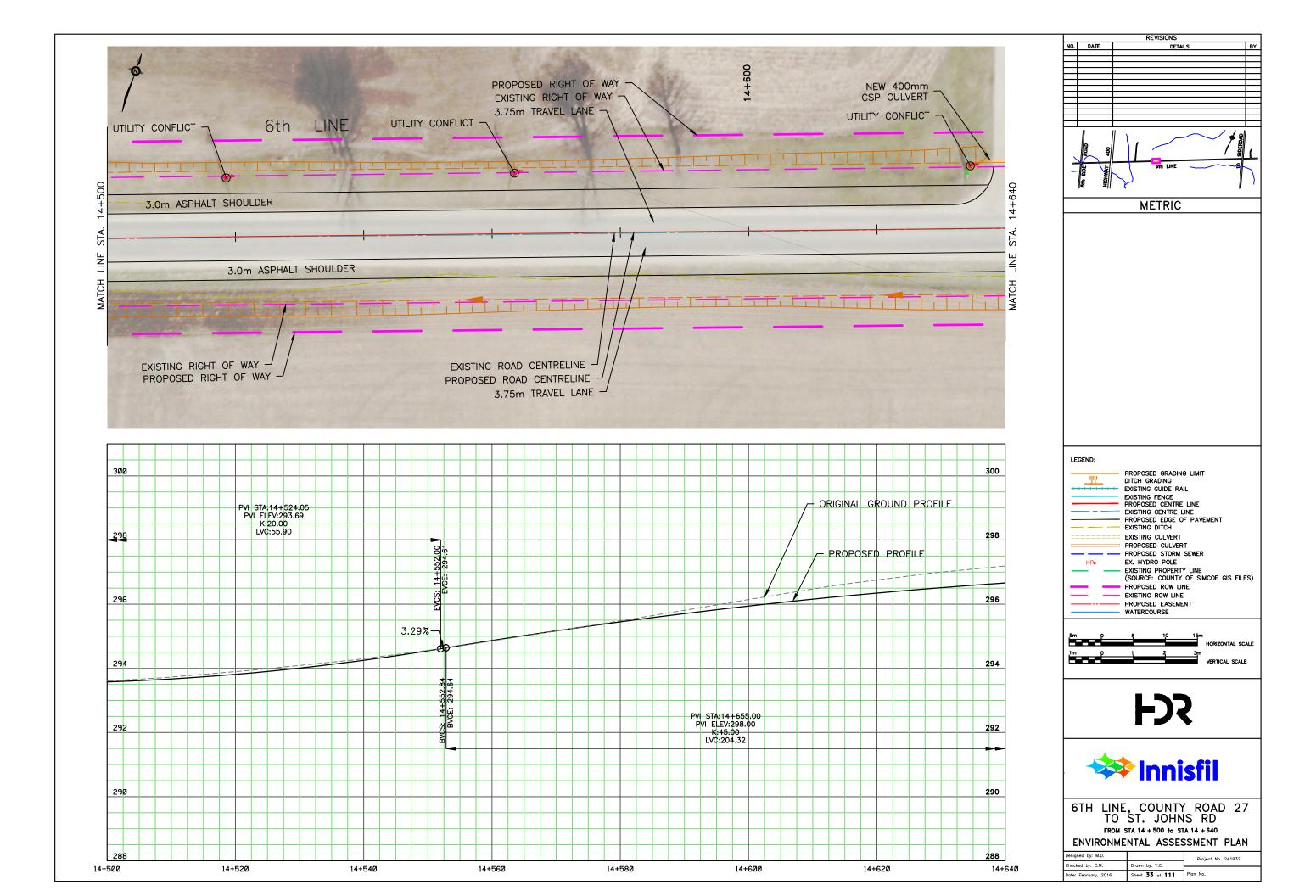


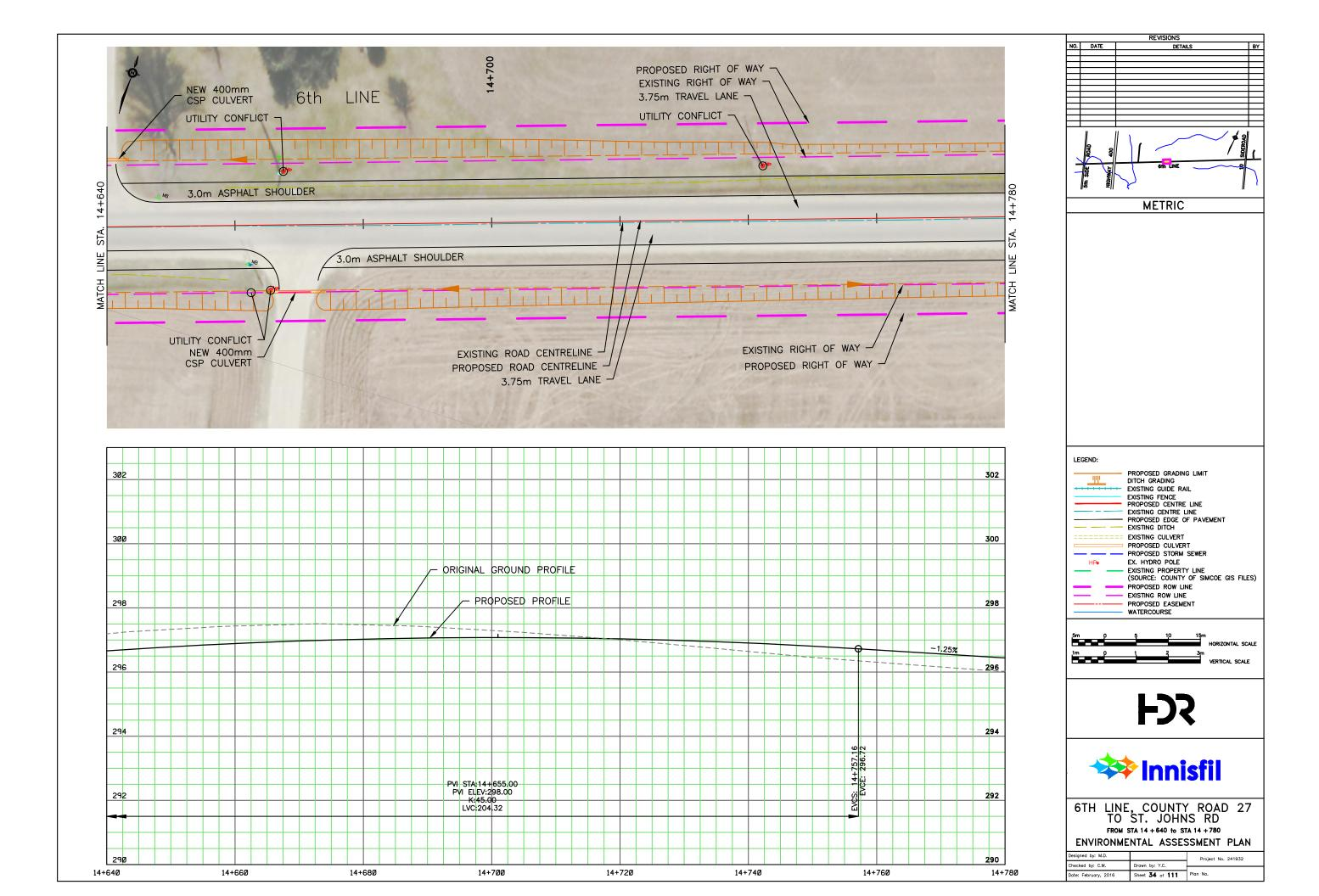





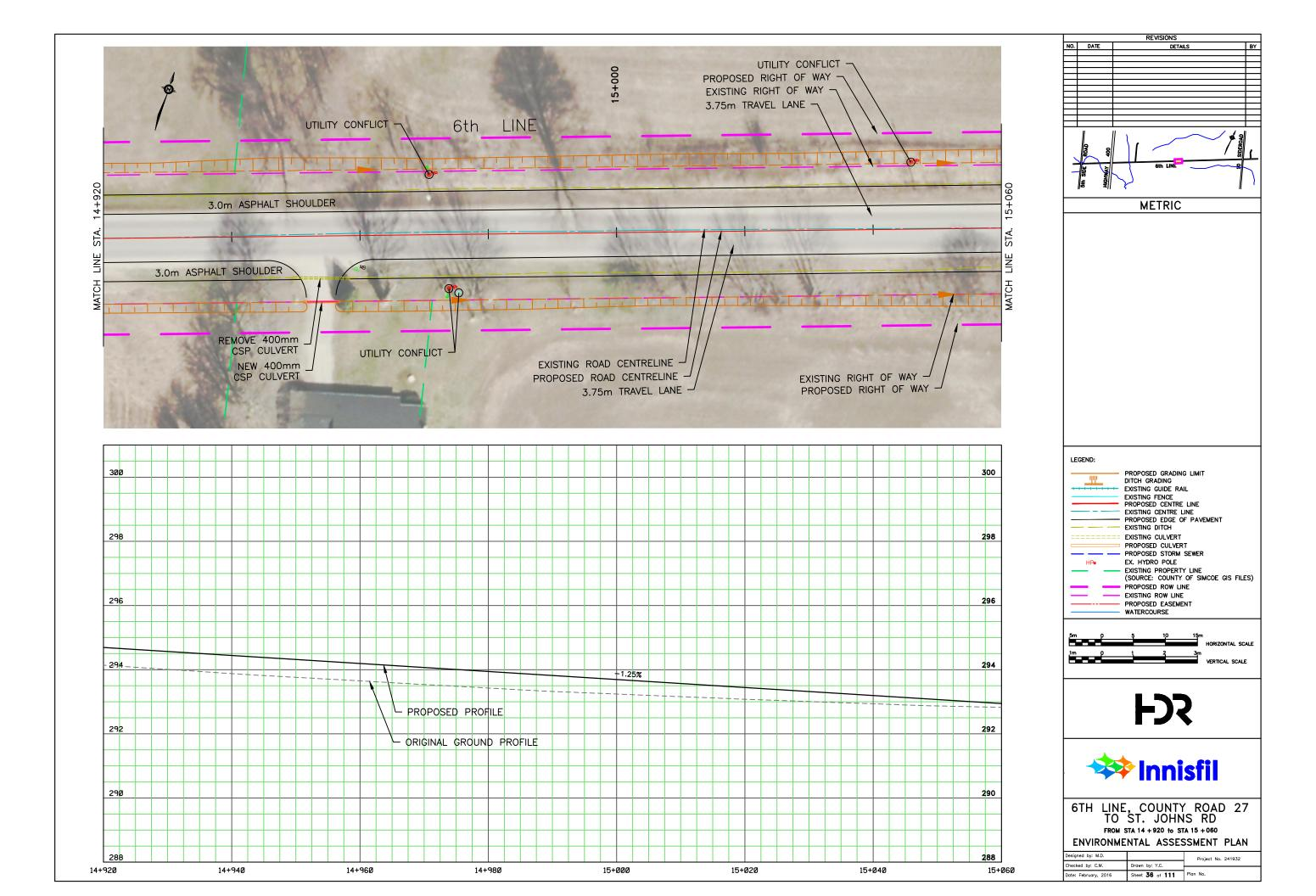


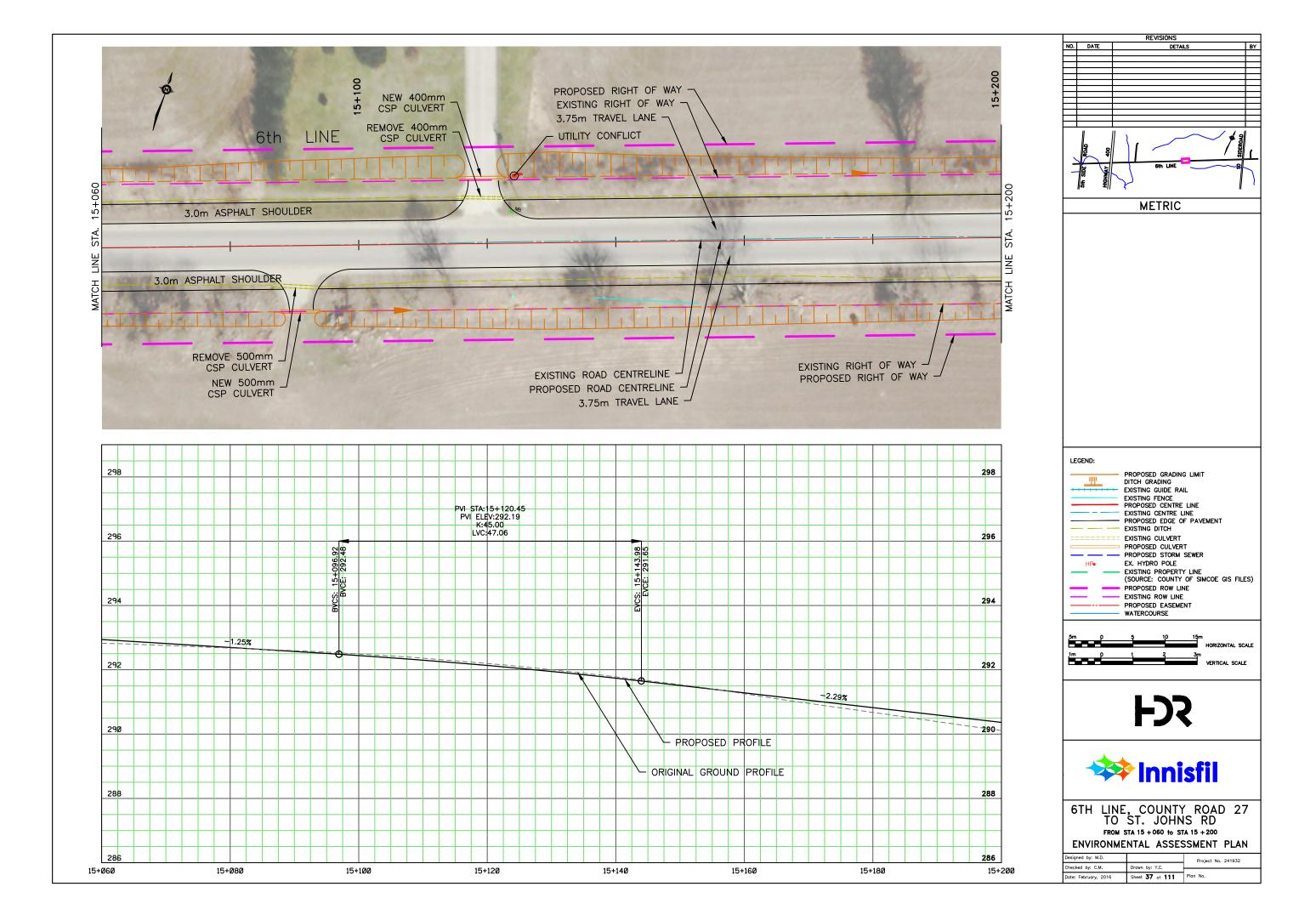


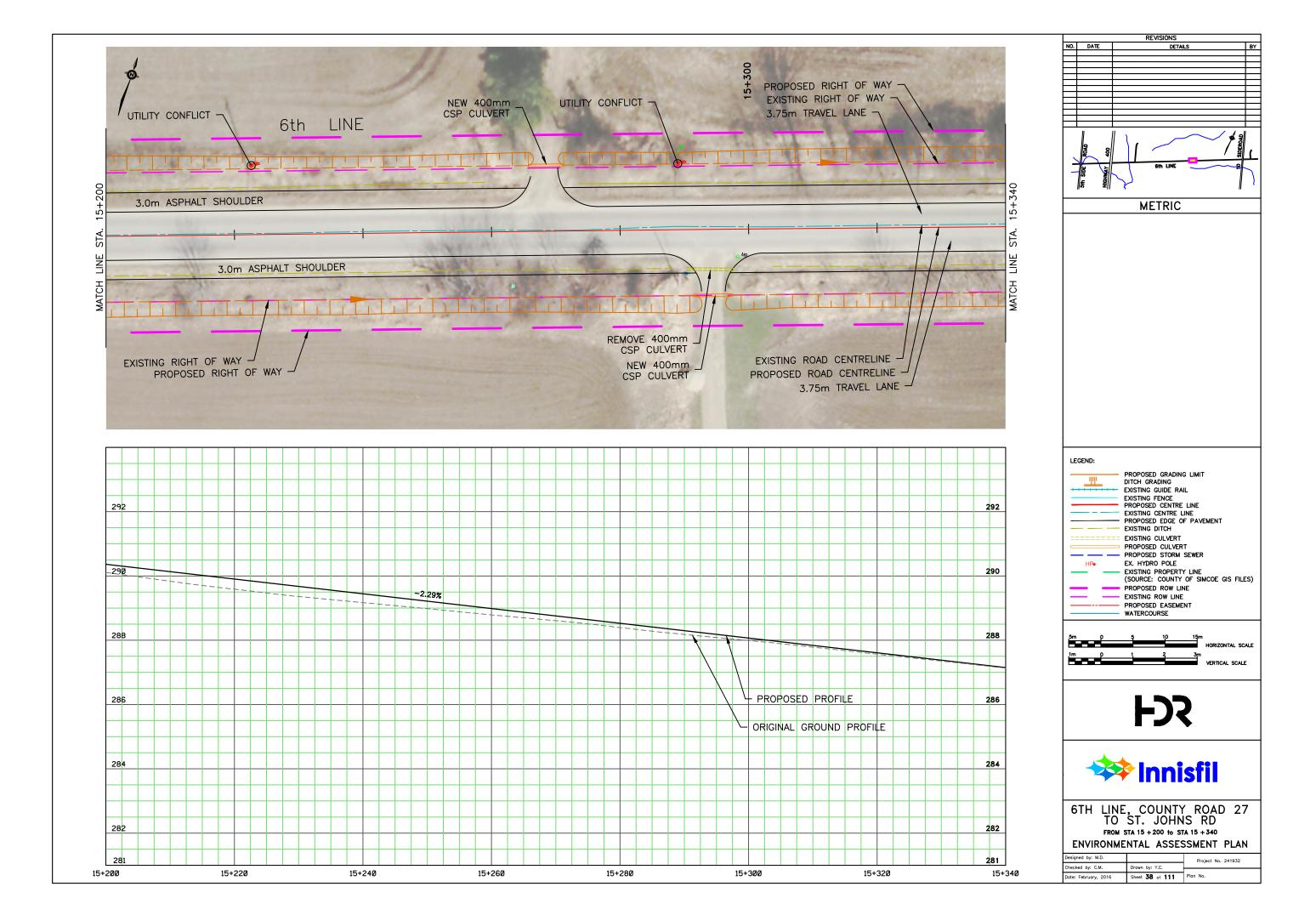


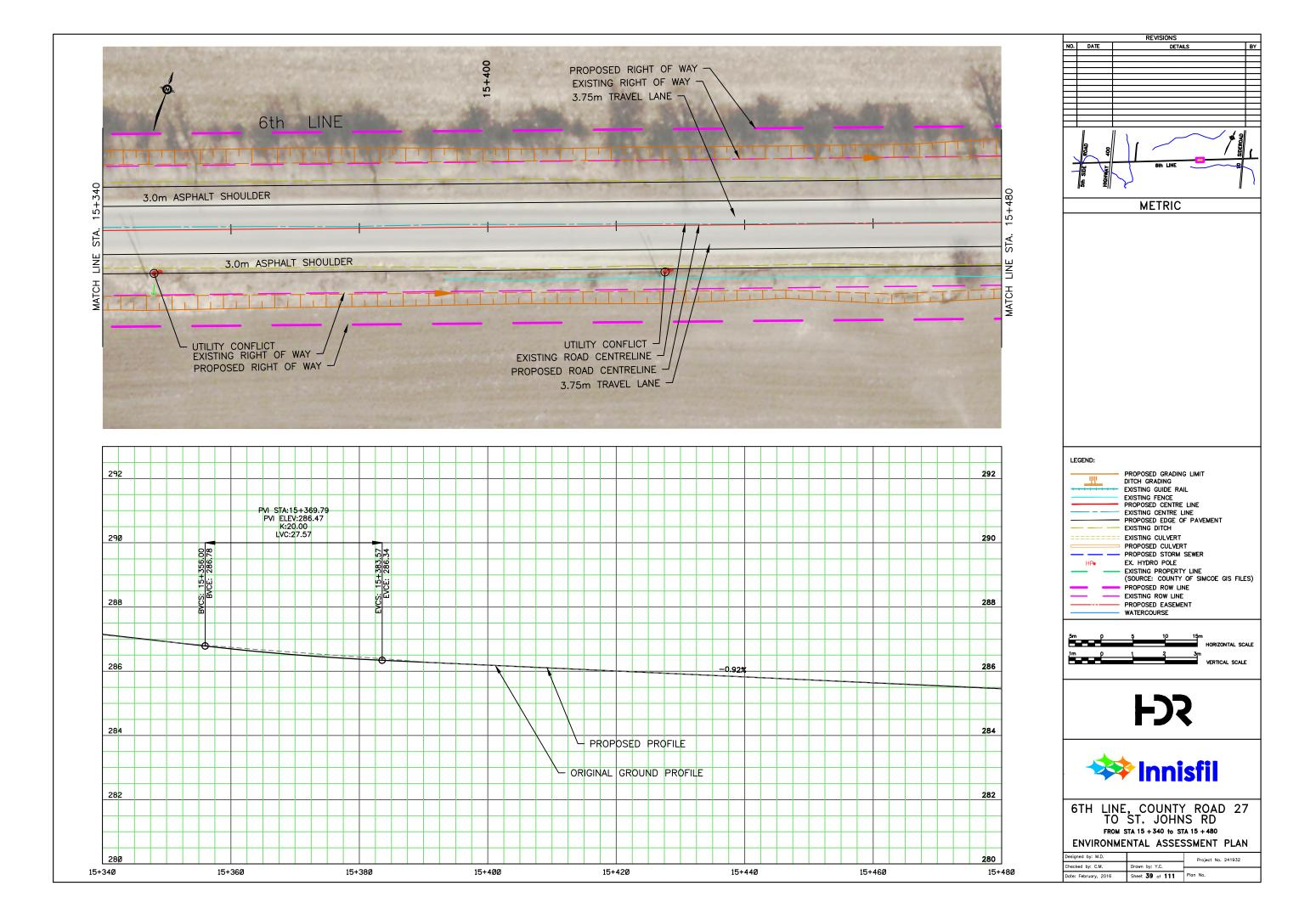


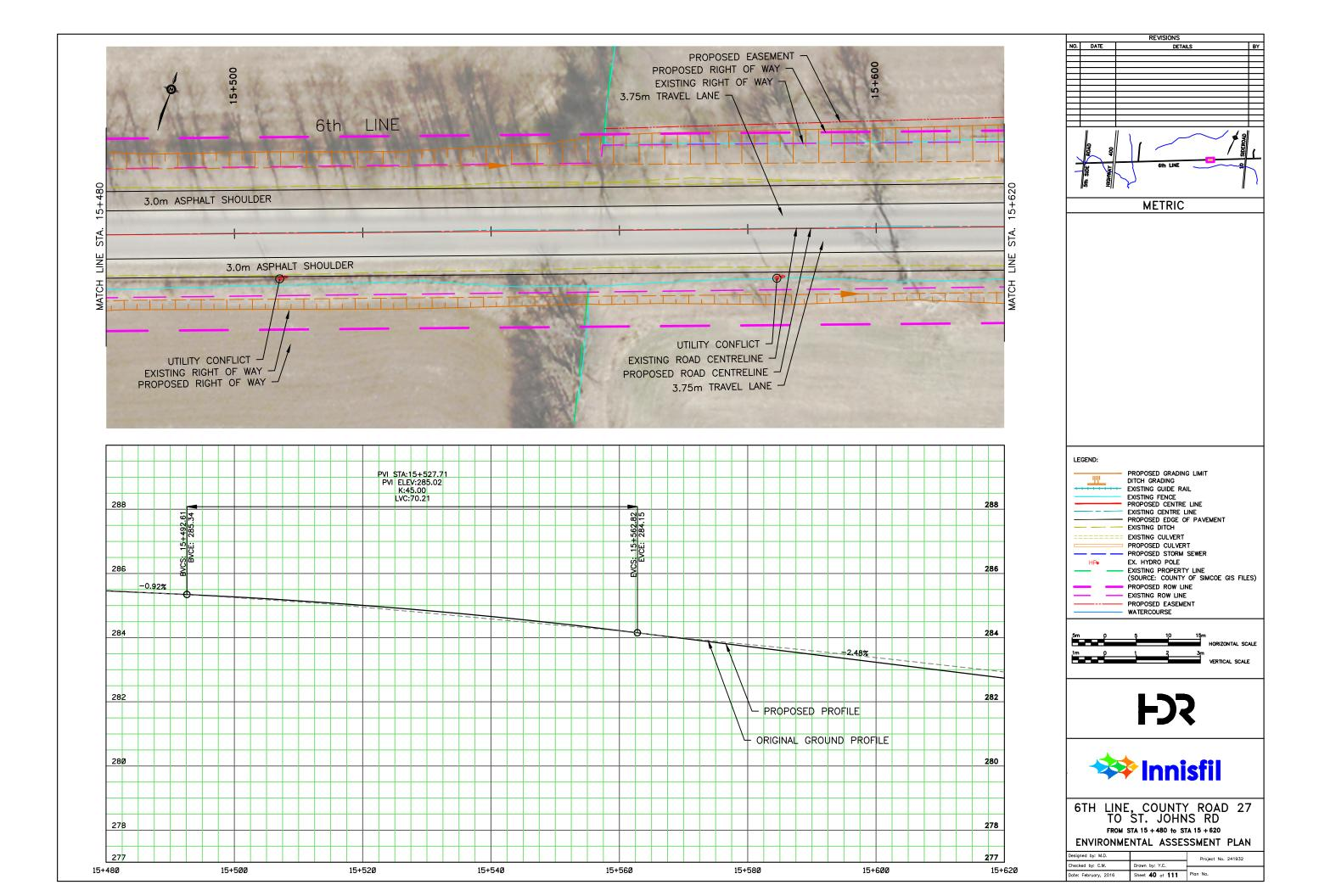


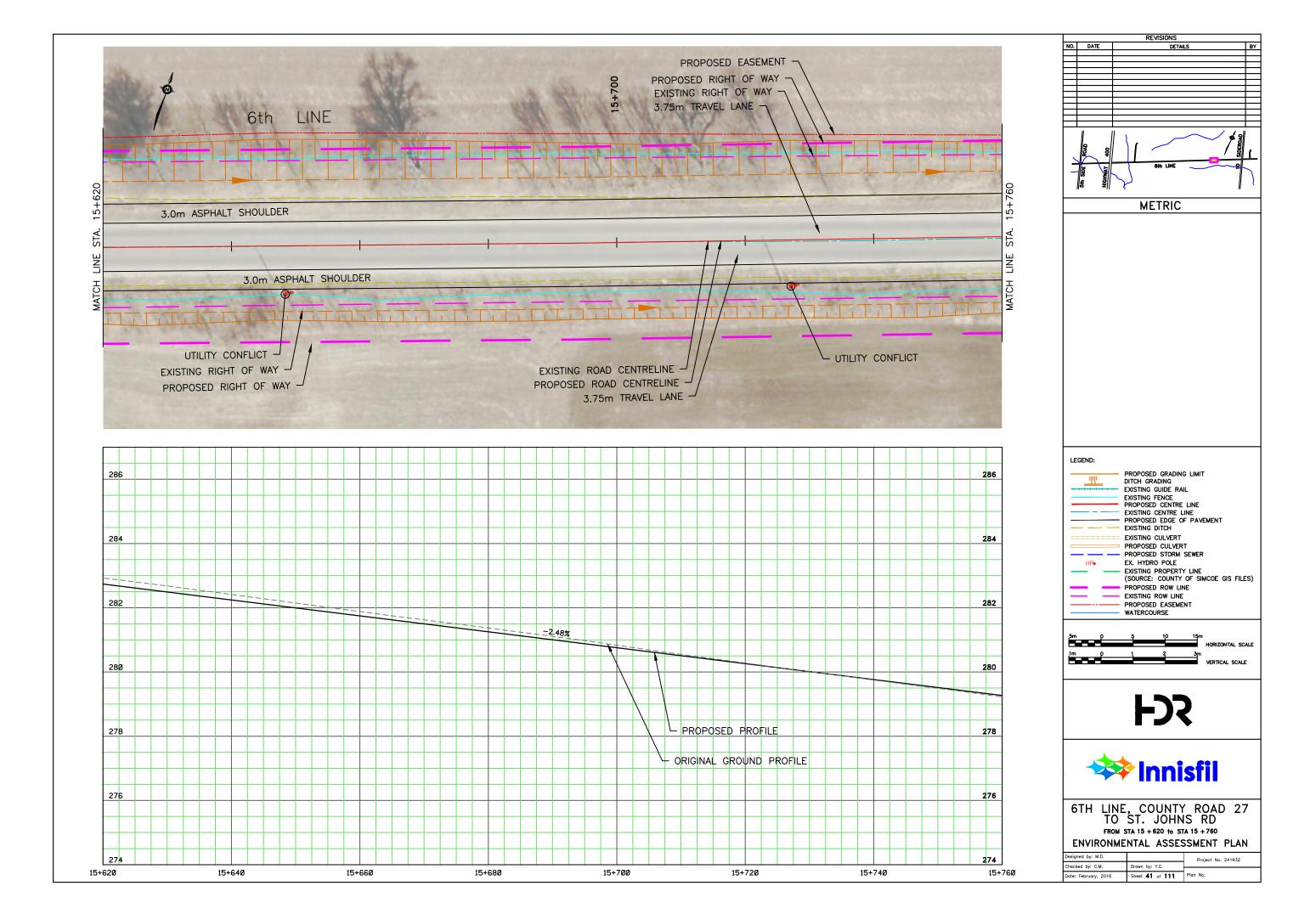


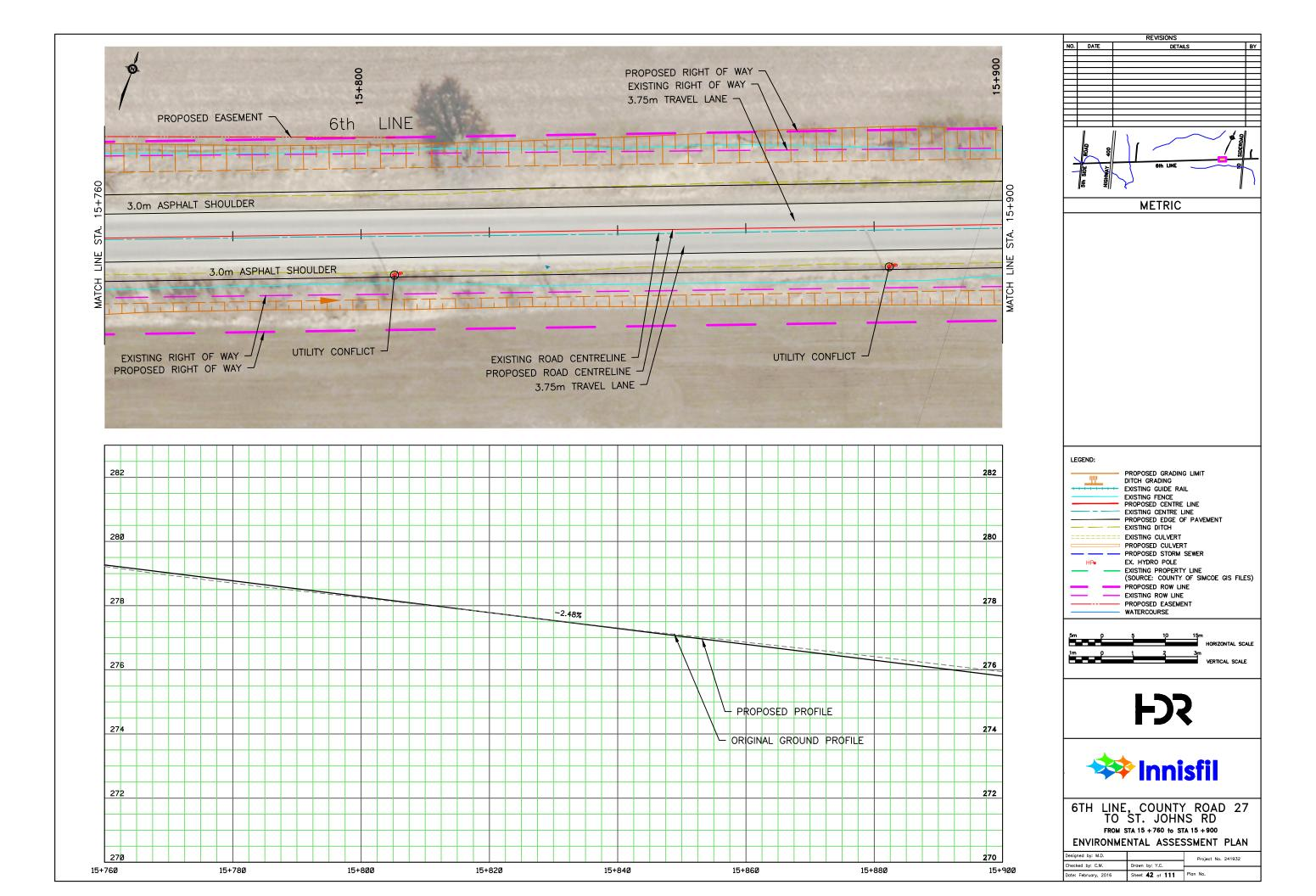


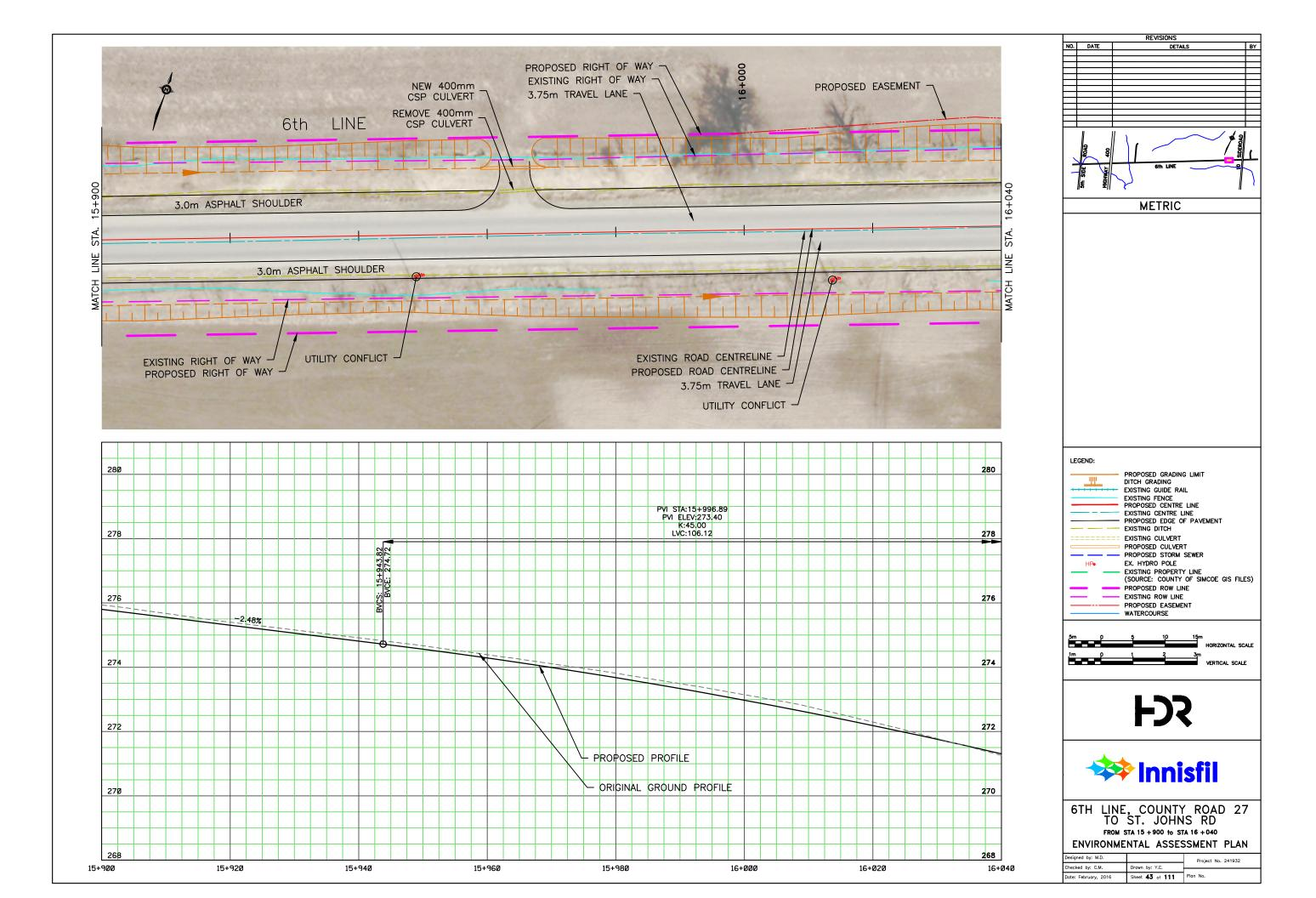















REVISIONS NO. DATE DETAILS BY METRIC LEGEND: PROPOSED GRADING LIMIT DITCH GRADING
EXISTING GUIDE RAIL
EXISTING FENCE
PROPOSED CENTRE LINE
EXISTING CENTRE LINE
PROPOSED EDGE OF PAVEMENT
EVISTING OITCH <u>\_\_\_\_\_</u> ---- EXISTING DITCH EXISTING CULVERT PROPOSED CULVERT EX. HYDRO POLE HPo - EXISTING PROPERTY LINE (SOURCE: COUNTY OF SIMCOE GIS FILES) PROPOSED ROW LINE EXISTING ROW LINE PROPOSED EASEMENT WATERCOURSE 5m () HORIZONTAL SCALE - Č 3m VERTICAL SCALE 1m p 1 **F** 🗱 Innisfil 6TH LINE, COUNTY ROAD 27 TO ST. JOHNS RD FROM STA 16 + 040 to STA 16 + 180 ENVIRONMENTAL ASSESSMENT PLAN Designed by: M.D. Project No. 241932 Checked by: C.M. Drawn by: Y.C. Date: February, 2016 Sheet 44 of 111 Plan No.

